

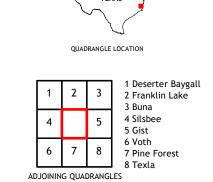


This map was produced to conform with the National Geospatial Program US Topo Product Standard, 2011. A metadata file associated with this product is draft version 0.6.18





Grid Zone Designation



ADJOINING QUADRANGLES



30.3750°