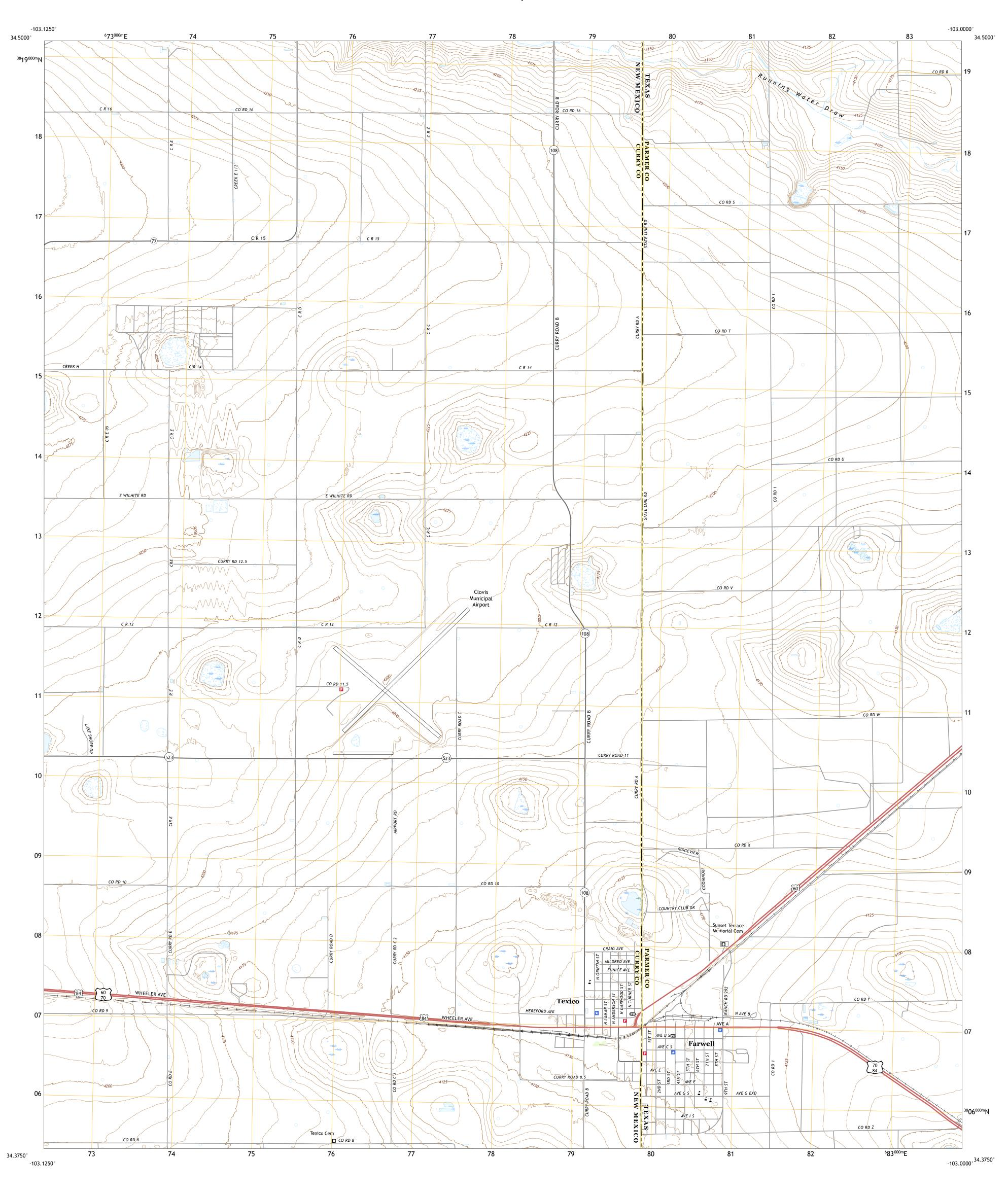

U.S. DEPARTMENT OF THE INTERIOR

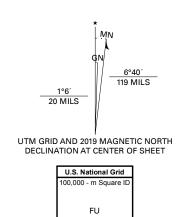
U.S. GEOLOGICAL SURVEY



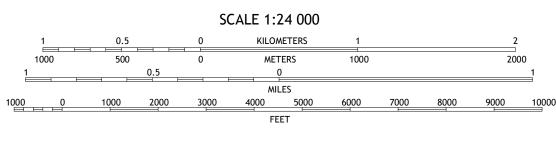


North American Datum of 1983 (NAD83) World Geodetic System of 1984 (WGS84). Projection and 1 000-meter grid:Universal Transverse Mercator, Zone 13S This map is not a legal document. Boundaries may be generalized for this map scale. Private lands within government reservations may not be shown. Obtain permission before entering private lands.NAIP, May 2016 - November 2016
U.S. Census Bureau, 2015 - 2018
.........GNIS, 1980 - 2018 Imagery... Roads..... Names.... Hydrography.......National Hydrography Dataset, 2014 - 2018
Contours......National Elevation Dataset, 2017
Boundaries......Multiple sources; see metadata file 2016 - 2017
Public Land Survey System..........BLM, 2016
Wetlands.....FWS National Wetlands Inventory 2003 - 2005

Produced by the United States Geological Survey



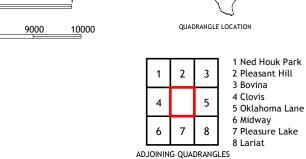
Grid Zone Designation 13S



CONTOUR INTERVAL 5 FEET
NORTH AMERICAN VERTICAL DATUM OF 1988

This map was produced to conform with the National Geospatial Program US Topo Product Standard, 2011.

A metadata file associated with this product is draft version 0.6.18



Secondary Hwy

Interstate Route

Ramp

ROAD CLASSIFICATION

US Route

Local Road

4WD