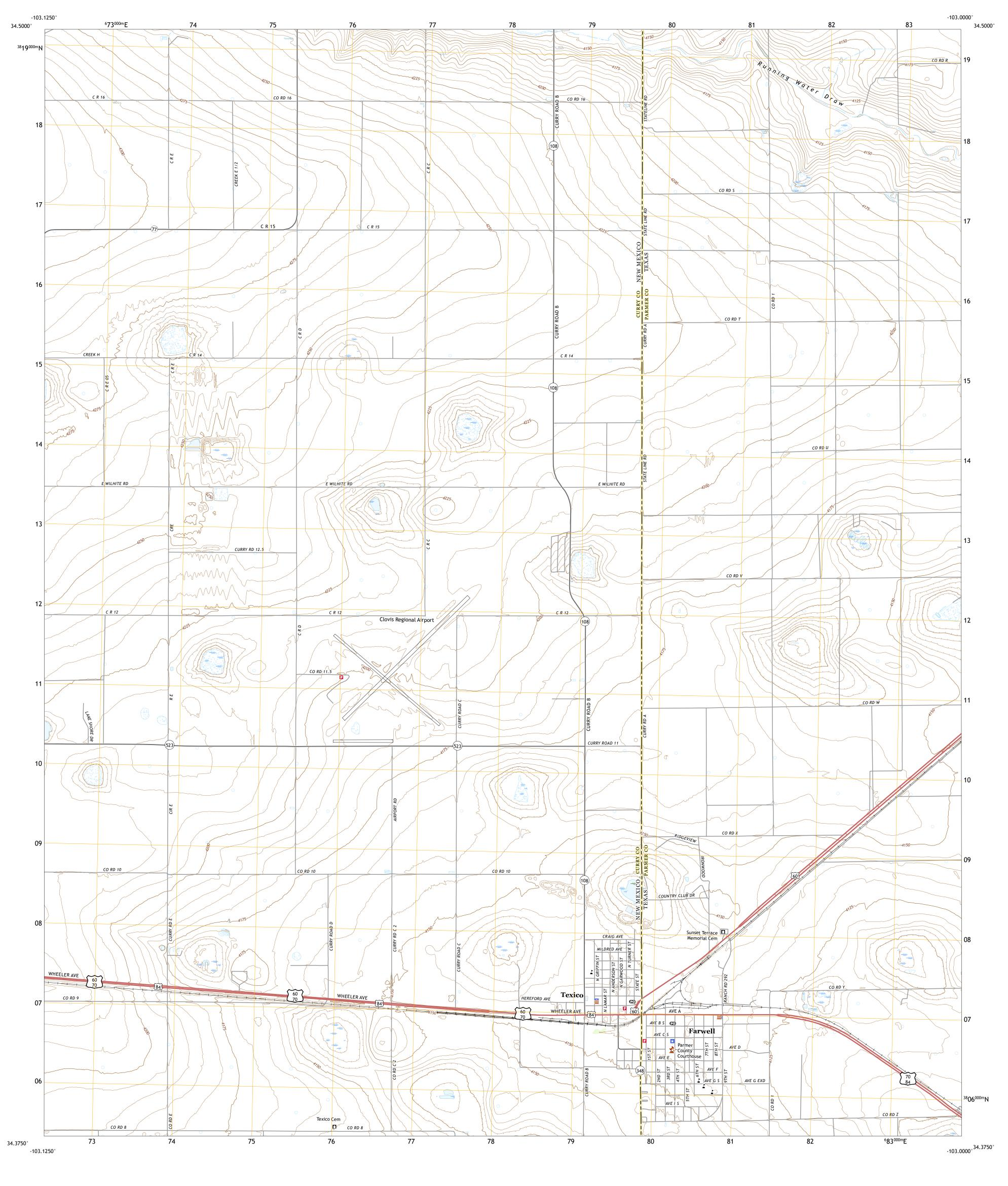
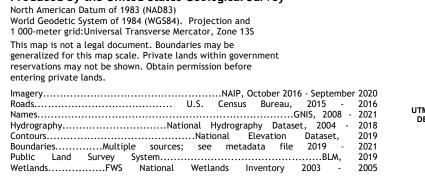
U.S. DEPARTMENT OF THE INTERIOR

U.S. GEOLOGICAL SURVEY






Produced by the United States Geological Survey

generalized for this map scale. Private lands within government reservations may not be shown. Obtain permission before

North American Datum of 1983 (NAD83) World Geodetic System of 1984 (WGS84). Projection and 1 000-meter grid:Universal Transverse Mercator, Zone 13S

This map is not a legal document. Boundaries may be

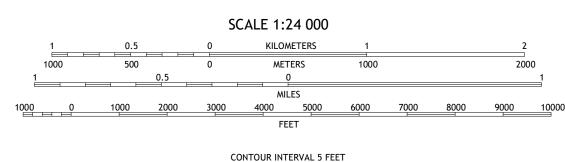
entering private lands.



U.S. National Grid 100,000 - m Square ID

FU

Grid Zone Designati 13S



NORTH AMERICAN VERTICAL DATUM OF 1988

This map was produced to conform with the National Geospatial Program US Topo Product Standard.



ADJOINING QUADRANGLES

4 Clovis

8 Lariat

5 Oklahoma Lane

6 Midway 7 Pleasure Lake

