



09

80

30.7500°

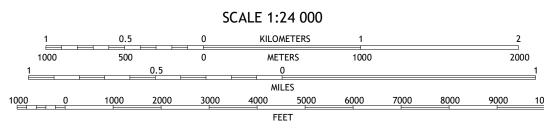
-97.8750°





Grid Zone Designation

Tucker Knob



CONTOUR INTERVAL 10 FEET NORTH AMERICAN VERTICAL DATUM OF 1988 This map was produced to conform with the National Geospatial Program US Topo Product Standard.



ADJOINING QUADRANGLES





3403^{000m}N

-97.7500° 30.7500°

619^{000m}E