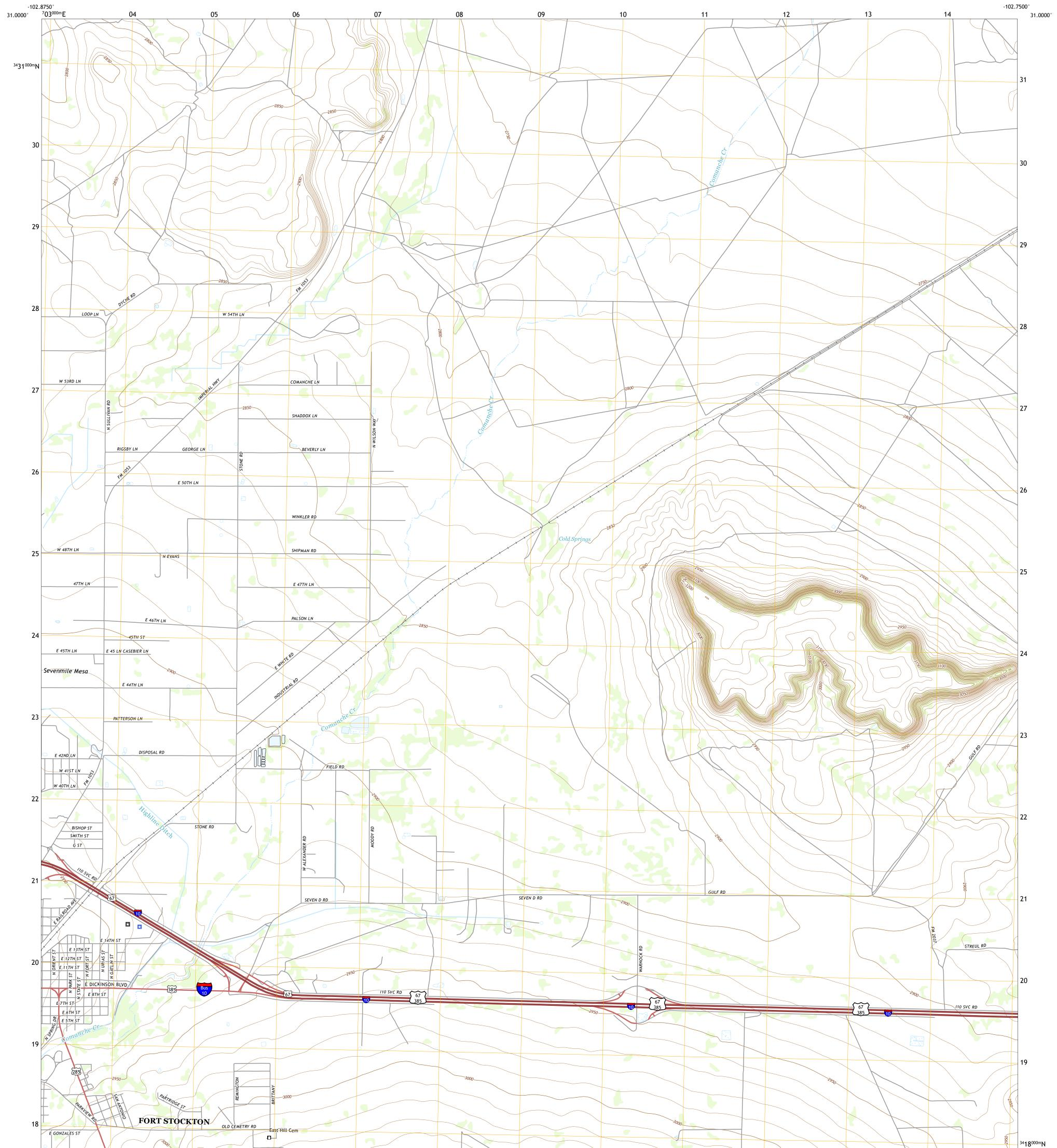



## U.S. DEPARTMENT OF THE INTERIOR U.S. GEOLOGICAL SURVEY









Produced by the United States Geological Survey North American Datum of 1983 (NAD83) World Geodetic System of 1984 (WGS84). Projection and 1 000-meter grid:Universal Transverse Mercator, Zone 13R This map is not a legal document. Boundaries may be generalized for this map scale. Private lands within government reservations may not be shown. Obtain permission before entering private lands.

 Imagery.......NAIP, August 2016 - November 2016

 Roads......U.S. Census Bureau, 2015 - 2018


 Names......GNIS, 1979 - 2018

 Hydrography.....National Hydrography Dataset, 2002 - 2018

 Contours.....National Elevation Dataset, 2006 - 2008

 Boundaries......Multiple sources; see metadata file 2016 - 2017

 Wetlands......FWS National Wetlands Inventory Not Available



## NSN. 7 6 4 3 0 1 6 3 9 6 1 9 1 NGA REF NO. US GS X 2 4 K 1 6 0 1 0