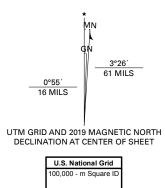




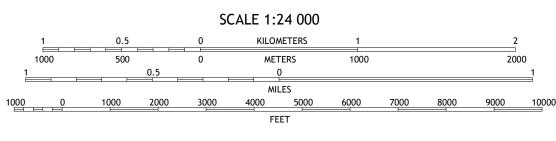
Boundaries..

Wetlands.

..Multiple

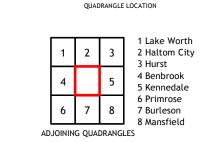


Grid Zone Designat



CONTOUR INTERVAL 10 FEET

NORTH AMERICAN VERTICAL DATUM OF 1988



ROAD CLASSIFICATION