

Produced by the United States Geological Survey North American Datum of 1983 (NAD83) World Geodetic System of 1984 (WGS84). Projection and 1 000-meter grid:Universal Transverse Mercator, Zone 15R This map is not a legal document. Boundaries may be generalized for this map scale. Private lands within government reservations may not be shown. Obtain permission before entering private lands. Imagery.... Roads..... Names..... Hydrography......

..FWS National Wetlands Inventory Not Available

45


43

Boundaries...

Wetlands...

29.5000°

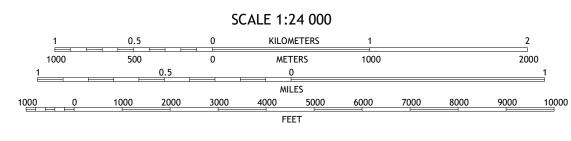
-94.6250°



UN

Grid Zone Designation

47

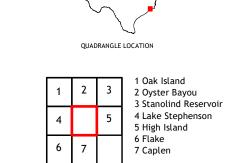


CONTOURS NOT PRESENT BECAUSE AVAILABLE ELEVATION DATA DO NOT MEET ACCURACY REQUIREMENTS

This map was produced to conform with the National Geospatial Program US Topo Product Standard.

49

48



ADJOINING QUADRANGLES

51

50



53

³54^{000m}E

-94.5000°