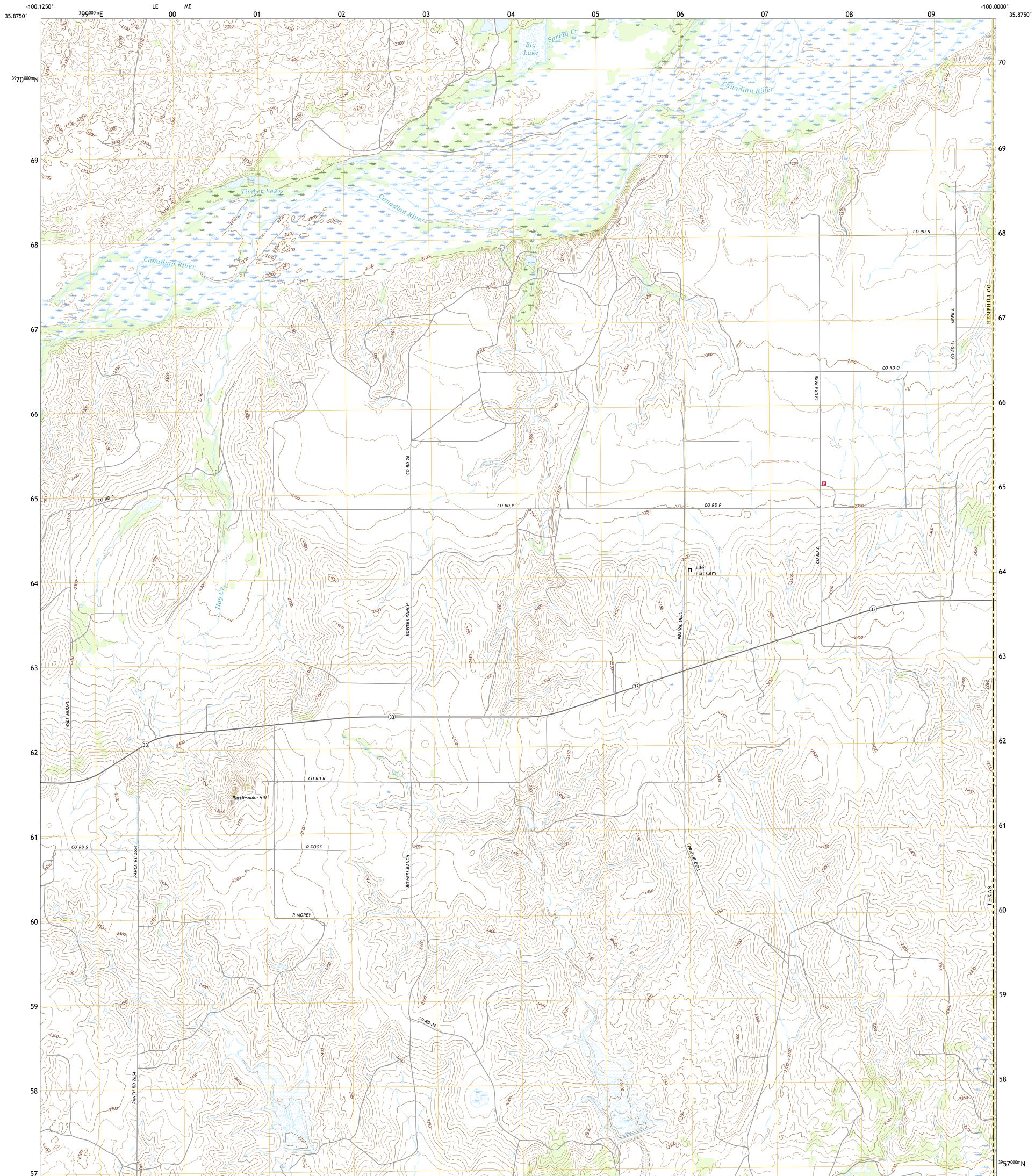
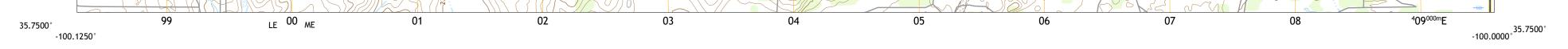


U.S. DEPARTMENT OF THE INTERIOR U.S. GEOLOGICAL SURVEY



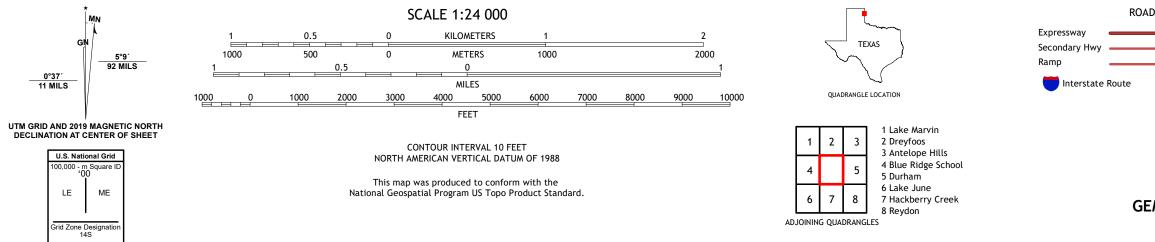
GEM QUADRANGLE TEXAS - OKLAHOMA 7.5-MINUTE SERIES





Produced by the United States Geological Survey North American Datum of 1983 (NAD83) World Geodetic System of 1984 (WGS84). Projection and 1 000-meter grid:Universal Transverse Mercator, Zone 14S This map is not a legal document. Boundaries may be generalized for this map scale. Private lands within government reservations may not be shown. Obtain permission before entering private lands.

Imagery......NAIP, September 2016 - July 2017 Roads......Q015 Names......GNIS, 1979 - 2018 Hydrography......Rational Hydrography Dataset, 2004 - 2018 Contours.....National Elevation Dataset, 2019 - 2019 Boundaries......Multiple sources; see metadata file 2019 - 2021 Public Land Survey System......BLM, 2021 Wetlands......BKS National Wetlands Inventory 1983 - 2008



ROAD CLASSIFICATION Local Connector _____ Local Road _____ 4WD US Route State Route

