


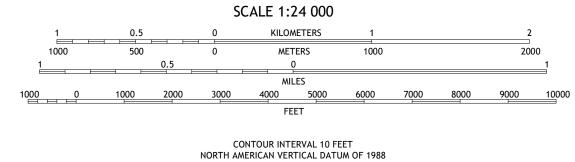
Produced by the United States Geological Survey



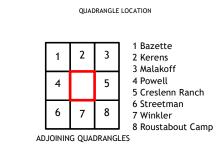
QA

Grid Zone Designa

14S 14R 32°N



This map was produced to conform with the National Geospatial Program US Topo Product Standard.



Ramp