
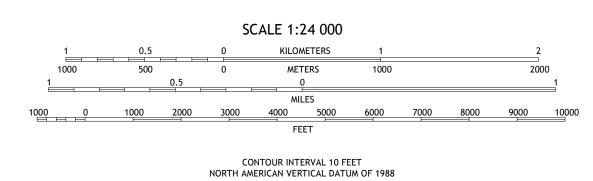


-98.3750°

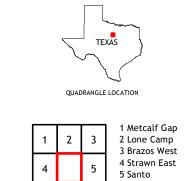


NA

Grid Zone Designation



This map was produced to conform with the National Geospatial Program US Topo Product Standard, 2011. A metadata file associated with this product is draft version 0.6.18



ADJOINING QUADRANGLES

6 Reddy Mountain 7 Turkey Creek

8 Morgan Mill





-98.2500°