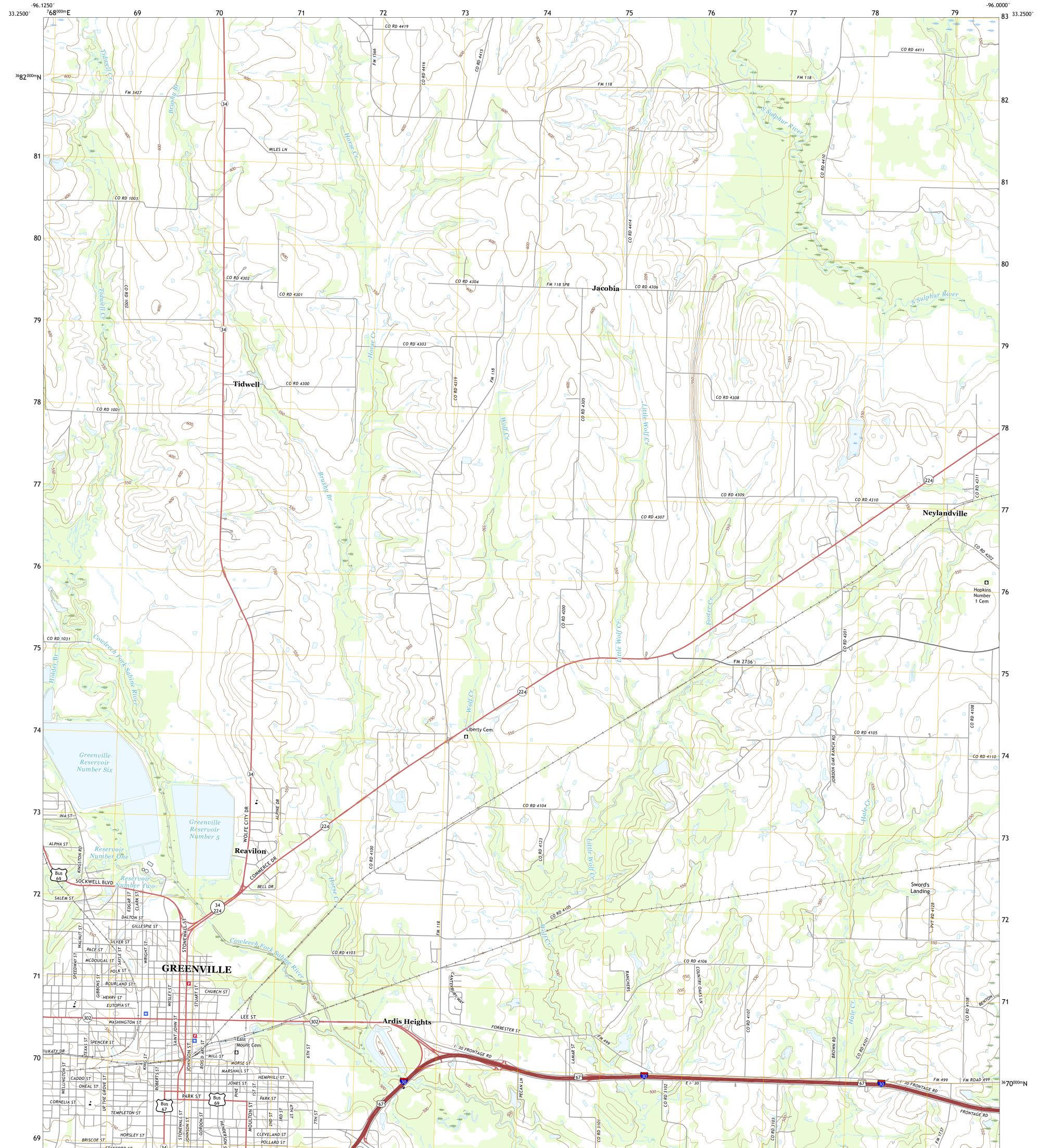
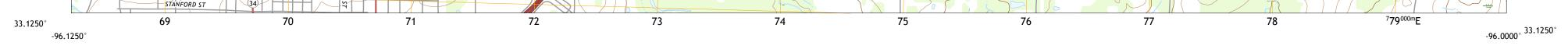


U.S. DEPARTMENT OF THE INTERIOR U.S. GEOLOGICAL SURVEY



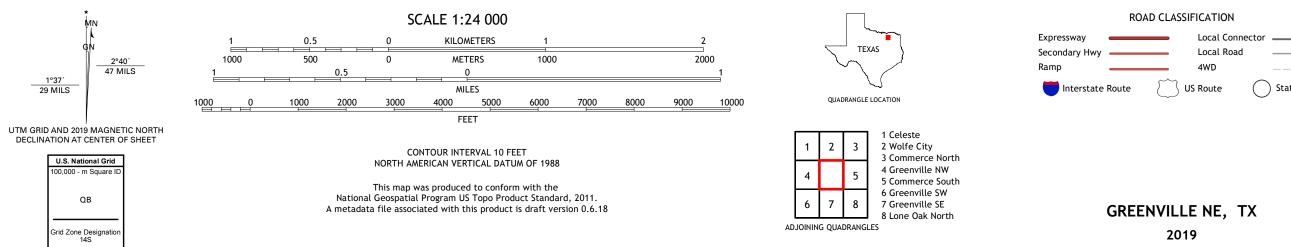
GREENVILLE NE QUADRANGLE TEXAS - HUNT COUNTY 7.5-MINUTE SERIES





Produced by the United States Geological Survey North American Datum of 1983 (NAD83) World Geodetic System of 1984 (WGS84). Projection and 1 000-meter grid: Universal Transverse Mercator, Zone 14S This map is not a legal document. Boundaries may be generalized for this map scale. Private lands within government reservations may not be shown. Obtain permission before entering private lands.

......NAIP, September 2016 - November 2016 U.S. Census Bureau, 2015 - 2018GNIS, 1979 - 2008 Imagery... Roads..... Names.... ional Hydrography Dataset, 2003National Elevation Dataset, 2004 - 2018 ; see metadata file 2016 - 2017 Hydrography..... ..National Contours.. Boundaries... ...Multiple sources; see metadata file 2016 -..FWS National Wetlands Inventory 1979 - 1982 Wetlands...



NSN. 7 6 4 3 0 1 6 3 9 6 3 7 5 NGA REF NO. US GSX24 K 7 0 2 5 4

State Route