


North American Datum of 1983 (NAD83) World Geodetic System of 1984 (WGS84). Projection and 1 000-meter grid:Universal Transverse Mercator, Zone 13R This map is not a legal document. Boundaries may be generalized for this map scale. Private lands within government reservations may not be shown. Obtain permission beforeNAIP, October 2016 - November 2016
U.S. Census Bureau, 2015
.....GNIS, Not AvailableNational Hydrography Dataset, 2002 - 2018National Elevation Dataset, 2006Multiple sources; see metadata file 2016 - 2017 ..FWS National Wetlands Inventory Not Available

entering private lands.

Hydrography......

Imagery.... Roads..... Names.....

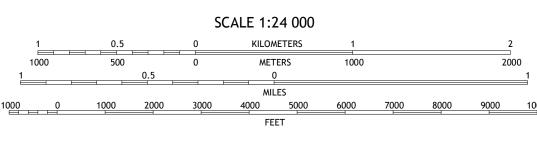
Boundaries...

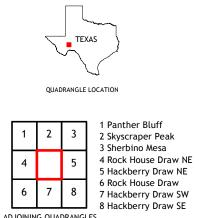


GΩ

GP

Grid Zone Designation





ADJOINING QUADRANGLES

