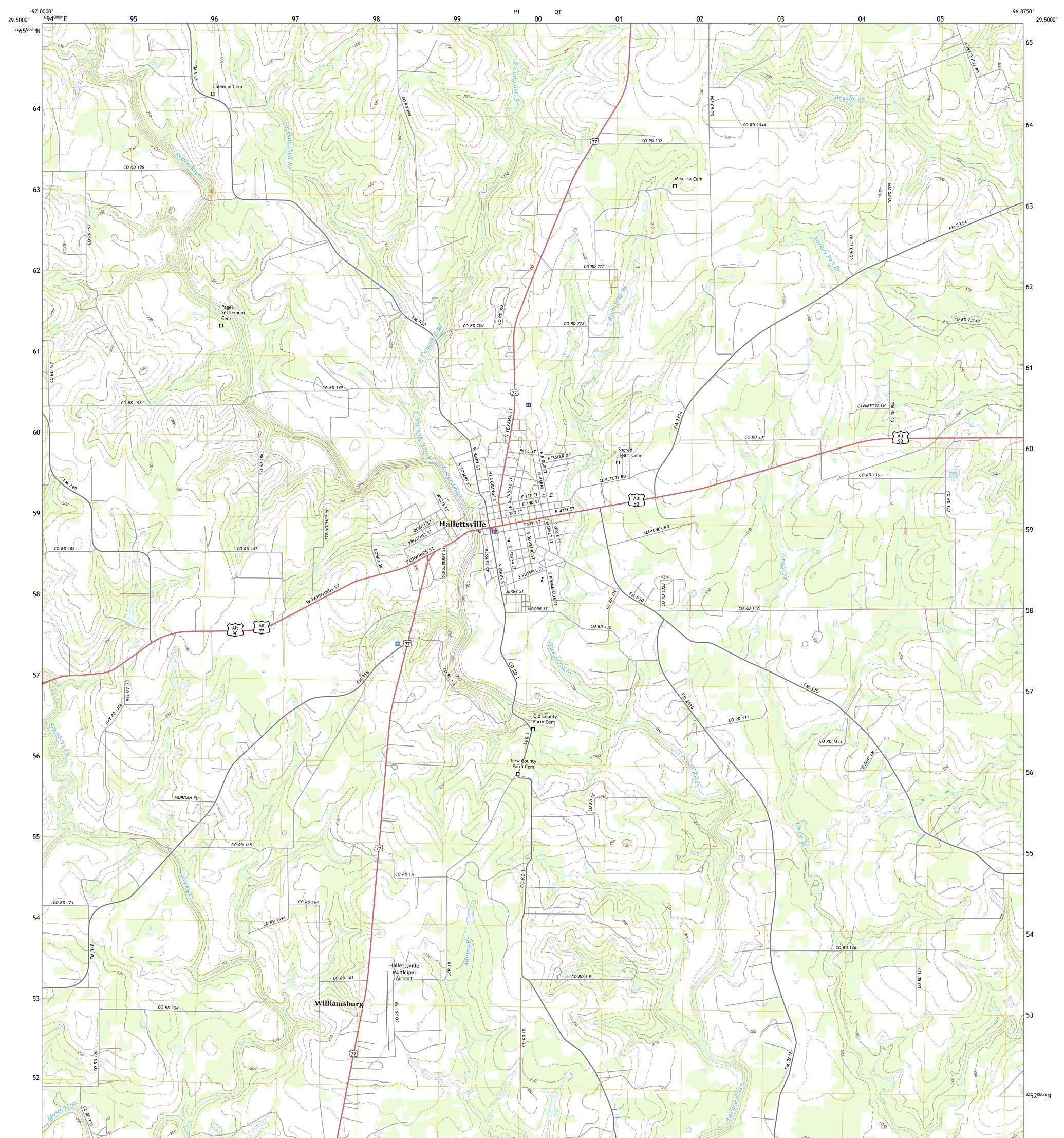
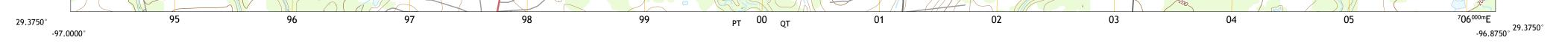


U.S. DEPARTMENT OF THE INTERIOR U.S. GEOLOGICAL SURVEY



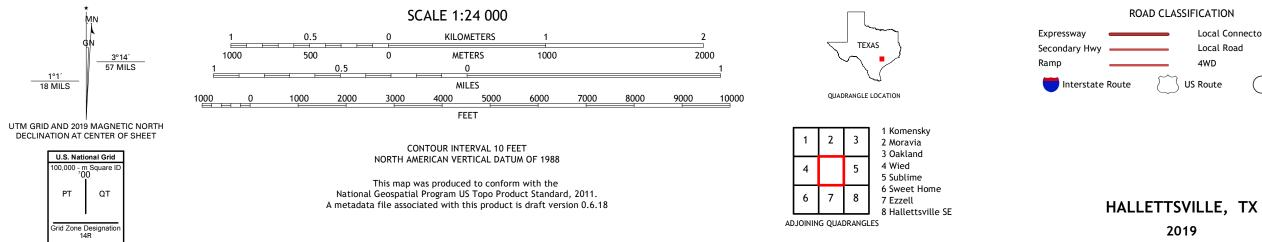
HALLETTSVILLE QUADRANGLE TEXAS - LAVACA COUNTY 7.5-MINUTE SERIES





Produced by the United States Geological Survey North American Datum of 1983 (NAD83) World Geodetic System of 1984 (WGS84). Projection and 1 000-meter grid:Universal Transverse Mercator, Zone 14R This map is not a legal document. Boundaries may be generalized for this map scale. Private lands within government reservations may not be shown. Obtain permission before entering private lands.

.....NAIP, September 2016 - November 2016 U.S. Census Bureau, 2015GNIS, 1979 - 2018National Hydrography Dataset, 2003National Elevation Dataset, 2008Aultiple sources; see metadata file 2016 - 2017 Imagery... Roads..... Names..... Hydrography..... Contours.. Boundaries... National 1992 Wetlands.. ..FWS Wetlands Inventory



ROAD CLASSIFICATION Local Connector _____ Local Road _____ 4WD US Route State Route

2019

