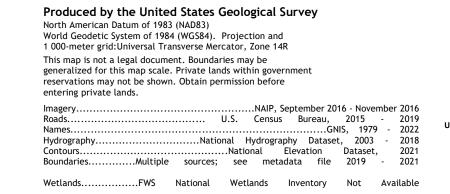



669^{000m}E

-97.2500° 29.3750°

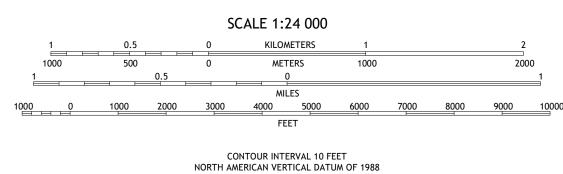


29.3750°

-97.3750°



Grid Zone Designation



This map was produced to conform with the National Geospatial Program US Topo Product Standard.



Ramp