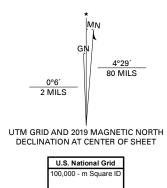




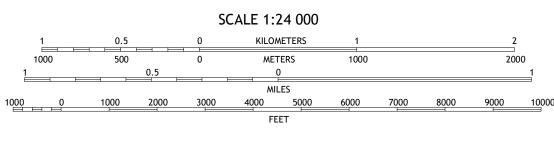
Produced by the United States Geological Survey

Wetlands...

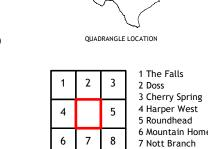


MU

Grid Zone Designation



CONTOUR INTERVAL 20 FEET NORTH AMERICAN VERTICAL DATUM OF 1988



ROAD CLASSIFICATION

HARPER EAST, TX

2019