


entering private lands.

Hydrography.....

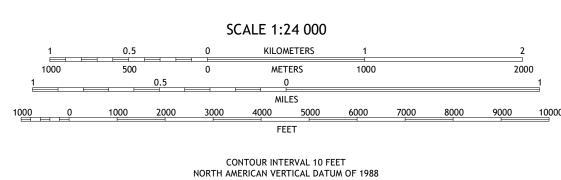
Imagery.... Roads..... Names.....

Boundaries...

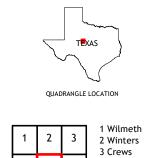
Wetlands...



Grid Zone Designation



This map was produced to conform with the National Geospatial Program US Topo Product Standard.



ADJOINING QUADRANGLES

4 Herring Ranch 5 Benoit

6 Rowena 7 Ballinger

8 Buffalo Bluff

