

⁵49^{000m}E

-98.5000° 27.2500°


..FWS National Wetlands Inventory Not Available

Produced by the United States Geological Survey

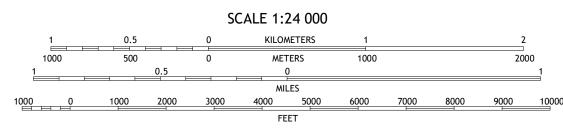
Wetlands...

27.2500°

 $\textbf{-98.6250}^{\circ}$



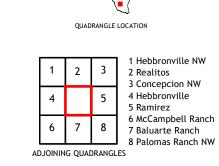
Grid Zone Designati 14R



CONTOUR INTERVAL 10 FEET NORTH AMERICAN VERTICAL DATUM OF 1988

This map was produced to conform with the National Geospatial Program US Topo Product Standard.

43



4WD

US Route

Secondary Hwy -

Interstate Route

Ramp