




Wetlands Inventory Not Available

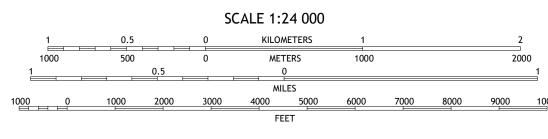
Produced by the United States Geological Survey

Wetlands...



FQ

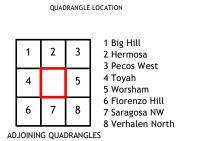
Grid Zone Designation 13R



CONTOUR INTERVAL 10 FEET NORTH AMERICAN VERTICAL DATUM OF 1988

This map was produced to conform with the National Geospatial Program US Topo Product Standard, 2011. A metadata file associated with this product is draft version 0.6.18





Secondary Hwy -

Interstate Route

Ramp

ROAD CLASSIFICATION

US Route

Local Connector ——

State Route

Local Road

4WD