
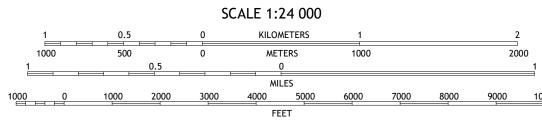


..FWS National Wetlands Inventory Not Available



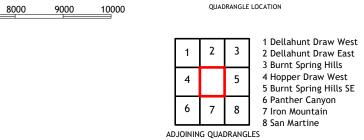
EQ

Grid Zone Designation 13R



CONTOUR INTERVAL 20 FEET NORTH AMERICAN VERTICAL DATUM OF 1988

This map was produced to conform with the National Geospatial Program US Topo Product Standard.



4WD

US Route

Secondary Hwy -

Interstate Route

Ramp