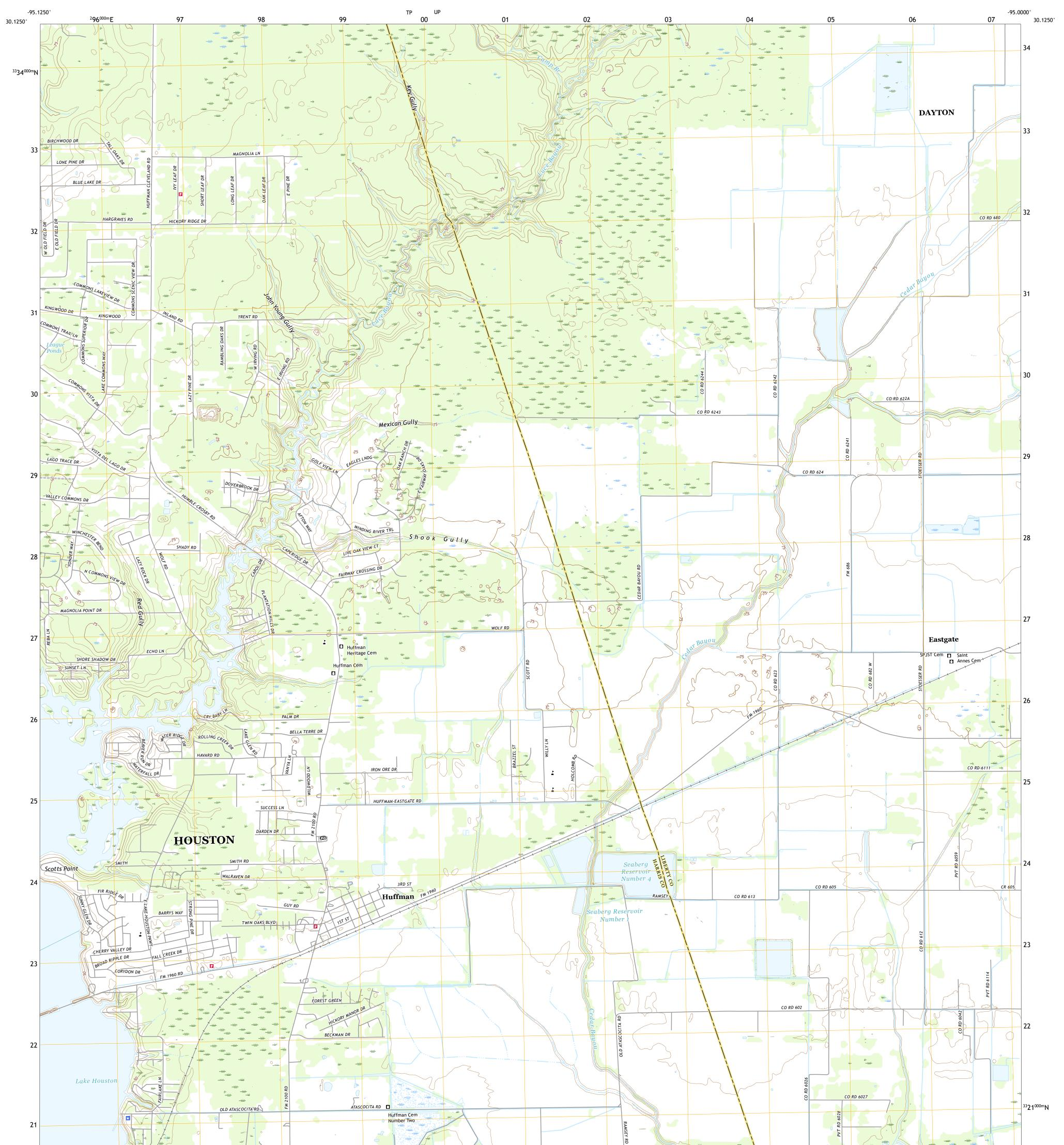



## U.S. DEPARTMENT OF THE INTERIOR U.S. GEOLOGICAL SURVEY



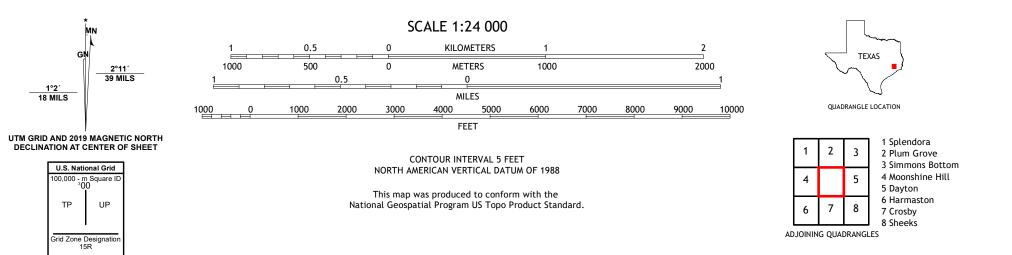
HUFFMAN QUADRANGLE TEXAS 7.5-MINUTE SERIES






Produced by the United States Geological Survey North American Datum of 1983 (NAD83) World Geodetic System of 1984 (WGS84). Projection and 1 000-meter grid:Universal Transverse Mercator, Zone 15R This map is not a legal document. Boundaries may be generalized for this map scale. Private lands within government reservations may not be shown. Obtain permission before entering private lands.

Imagery......NAIP, September 2016 - November 2016Roads.....U.S.CensusBureau,2015 - 2019Names......GNIS,1979 - 2022Hydrography.....NationalHydrographyDataset,2003 - 2022Contours.....NationalElevationBoundaries.....Multiplesources;seemetadatafile2019 - 2021Wetlands.....FWSNationalWetlandsInventoryNotAvailable





HUFFMAN, TX 2022

