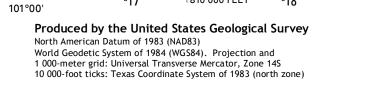
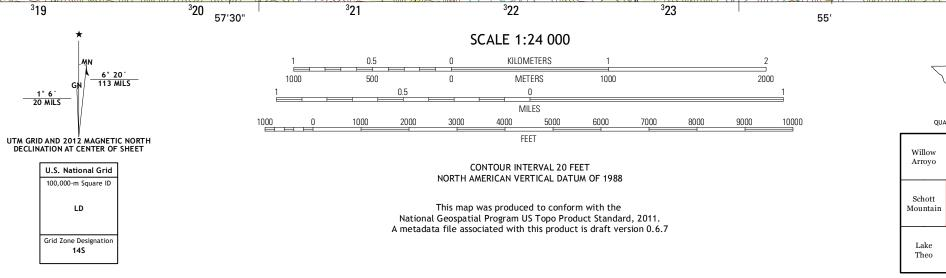


³19



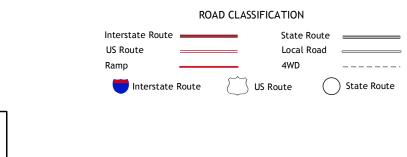




³22

³23

³21



³26



2012

ADJOINING 7.5' QUADRANGLES

³25

TEXAS

QUADRANGLE LOCATION

Brice

Hughes Canyon

Turkey

Lesley

Heel Fly

Tampico Siding

Draw

.....NAIP, August 2010©2006-2012 TomTomGNIS, 2012National Hydrography Dataset, 2010National Elevation Dataset, 2007Census, IBWC, IBC, USGS, 1972 - 2012 Imagery... Roads..... Names..... Hydrography.... Contours..... Boundaries.....

³17

34°30'