
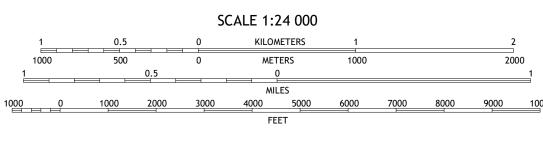


entering private lands.



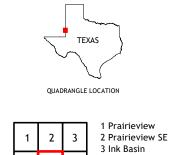
FS

Grid Zone Designation



CONTOUR INTERVAL 10 FEET NORTH AMERICAN VERTICAL DATUM OF 1988

This map was produced to conform with the National Geospatial Program US Topo Product Standard.



ADJOINING QUADRANGLES

4 Humble City NW 5 Higginbotham

6 Humble City 7 Humble City SE 8 Denver City SW



2022