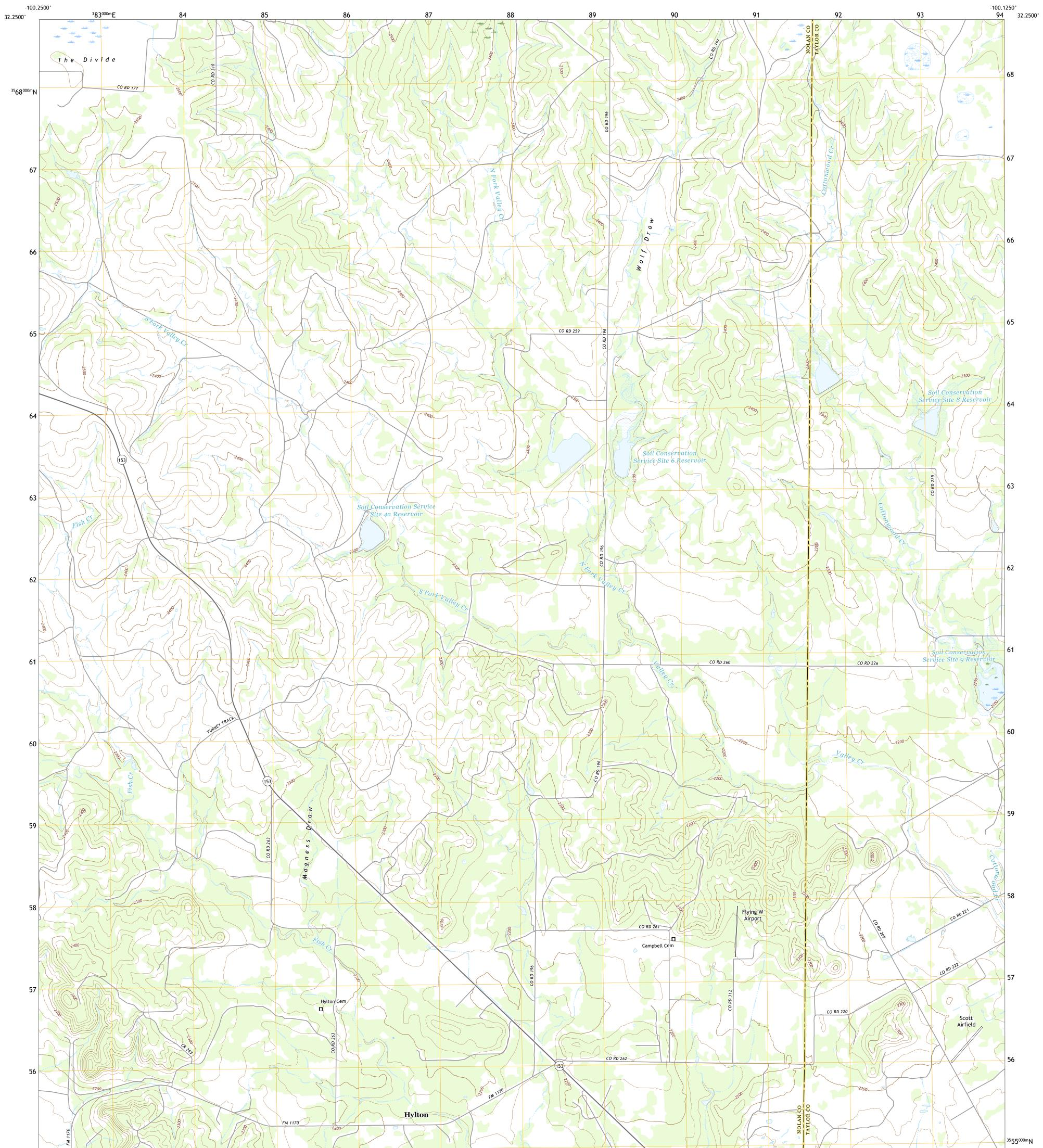



## U.S. DEPARTMENT OF THE INTERIOR U.S. GEOLOGICAL SURVEY



HYLTON QUADRANGLE TEXAS 7.5-MINUTE SERIES





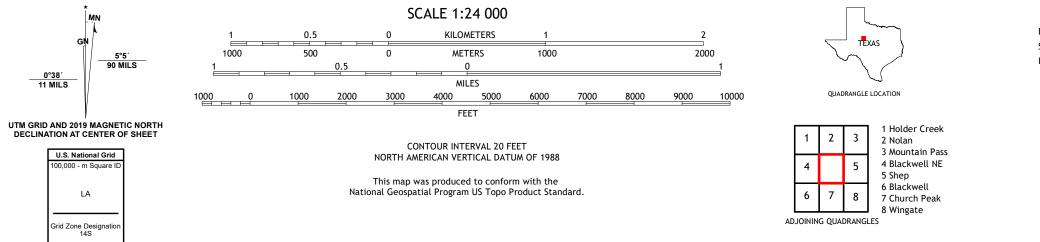
Produced by the United States Geological Survey North American Datum of 1983 (NAD83) World Geodetic System of 1984 (WGS84). Projection and 1 000-meter grid:Universal Transverse Mercator, Zone 145 This map is not a legal document. Boundaries may be generalized for this map scale. Private lands within government reservations may not be shown. Obtain permission before entering private lands.

Imagery.... Roads..... Names..... Hydrography..... Contours.... Boundaries.... Wetlands... ..FWS National Wetlands Inventory Not Available

GN

LA

0°38´ 11 MILS



ROAD CLASSIFICATION Local Connector \_\_\_\_\_ Expressway Local Road Secondary Hwy 🗕 \_\_\_\_\_ Ramp 4WD \_\_\_\_\_ US Route State Route Interstate Route

HYLTON, TX

2022

