


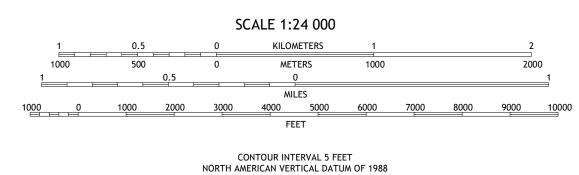
28.8750°

-96.8750°



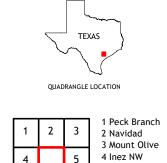
QT

QS Grid Zone Designar 14R 12



This map was produced to conform with the National Geospatial Program US Topo Product Standard.

13



ADJOINING QUADRANGLES

5 Edna

6 Victoria East 7 Marcado Creek 8 La Salle



INEZ QUADRANGLE TEXAS

7.5-MINUTE SERIES

⁷19^{000m}E

-96.7500° 28.8750°