
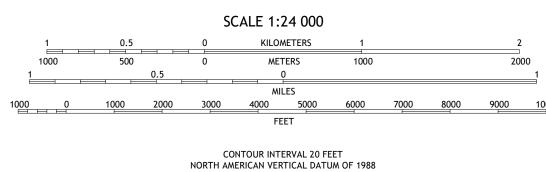


..FWS National Wetlands Inventory Not Available

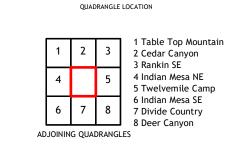


GQ KV

102°W



This map was produced to conform with the National Geospatial Program US Topo Product Standard.



Ramp