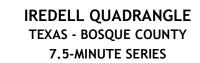
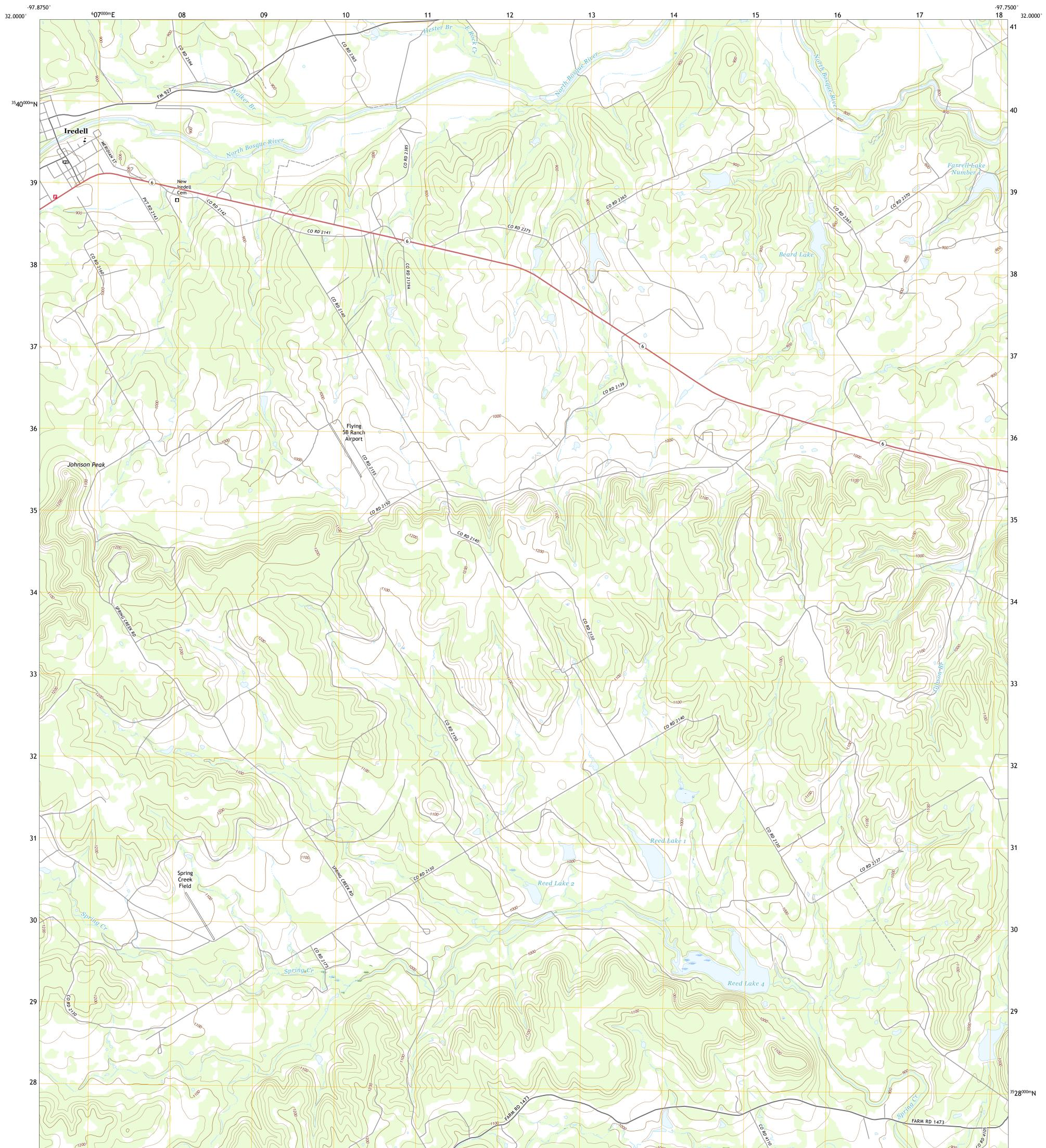


U.S. DEPARTMENT OF THE INTERIOR U.S. GEOLOGICAL SURVEY









Produced by the United States Geological Survey North American Datum of 1983 (NAD83) World Geodetic System of 1984 (WGS84). Projection and 1 000-meter grid:Universal Transverse Mercator, Zone 14R This map is not a legal document. Boundaries may be generalized for this map scale. Private lands within government reservations may not be shown. Obtain permission before entering private lands.

 Imagery......NAIP, August 2016 - November 2016

 Roads......NAIP, August 2016 - November 2016

 Roads.......U.S. Census Bureau, 2015 - 2018

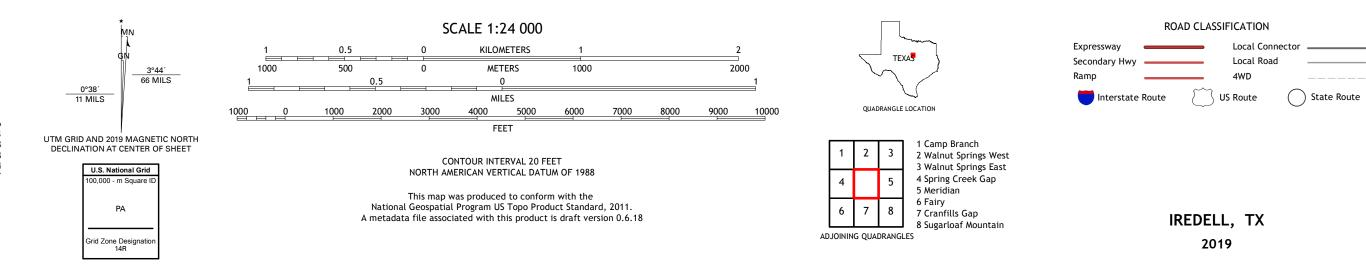
 Names.......GNIS, 1979 - 2018

 Hydrography.....National Hydrography Dataset, 2002 - 2018

 Contours.....National Elevation Dataset, 2004

 Boundaries.....Multiple sources; see metadata file 2016 - 2017

 Wetlands......FWS National Wetlands Inventory 1981



NSN. 7643016396680 NGA REF NO. USGSX24K22018