


77

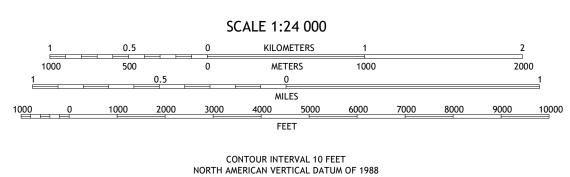
31.8750°

-95.3750°

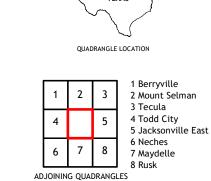


Grid Zone Designa

15S 15R 32°N



This map was produced to conform with the National Geospatial Program US Topo Product Standard.





 $^{2}87^{000m}E$ 

\_\_\_\_\_31.8750° -95.2500°