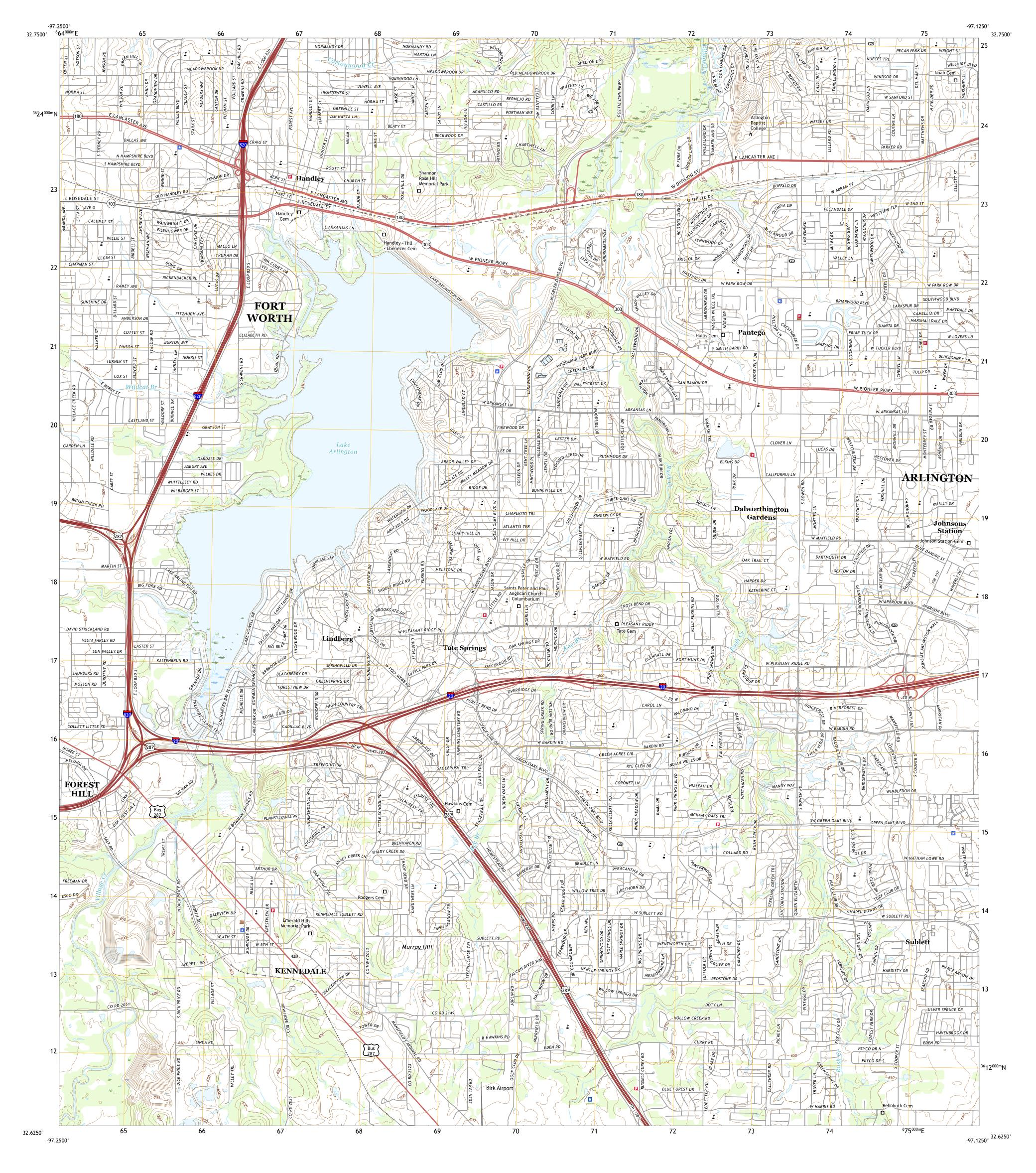




U.S. DEPARTMENT OF THE INTERIOR

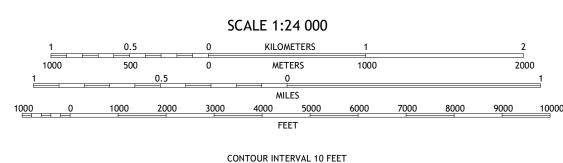
**U.S. GEOLOGICAL SURVEY** 







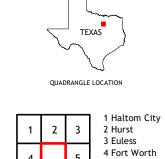
Grid Zone Designal 14S



NORTH AMERICAN VERTICAL DATUM OF 1988

This map was produced to conform with the

National Geospatial Program US Topo Product Standard.



ADJOINING QUADRANGLES

5 Arlington

6 Burleson

7 Mansfield

8 Britton

