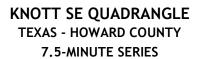
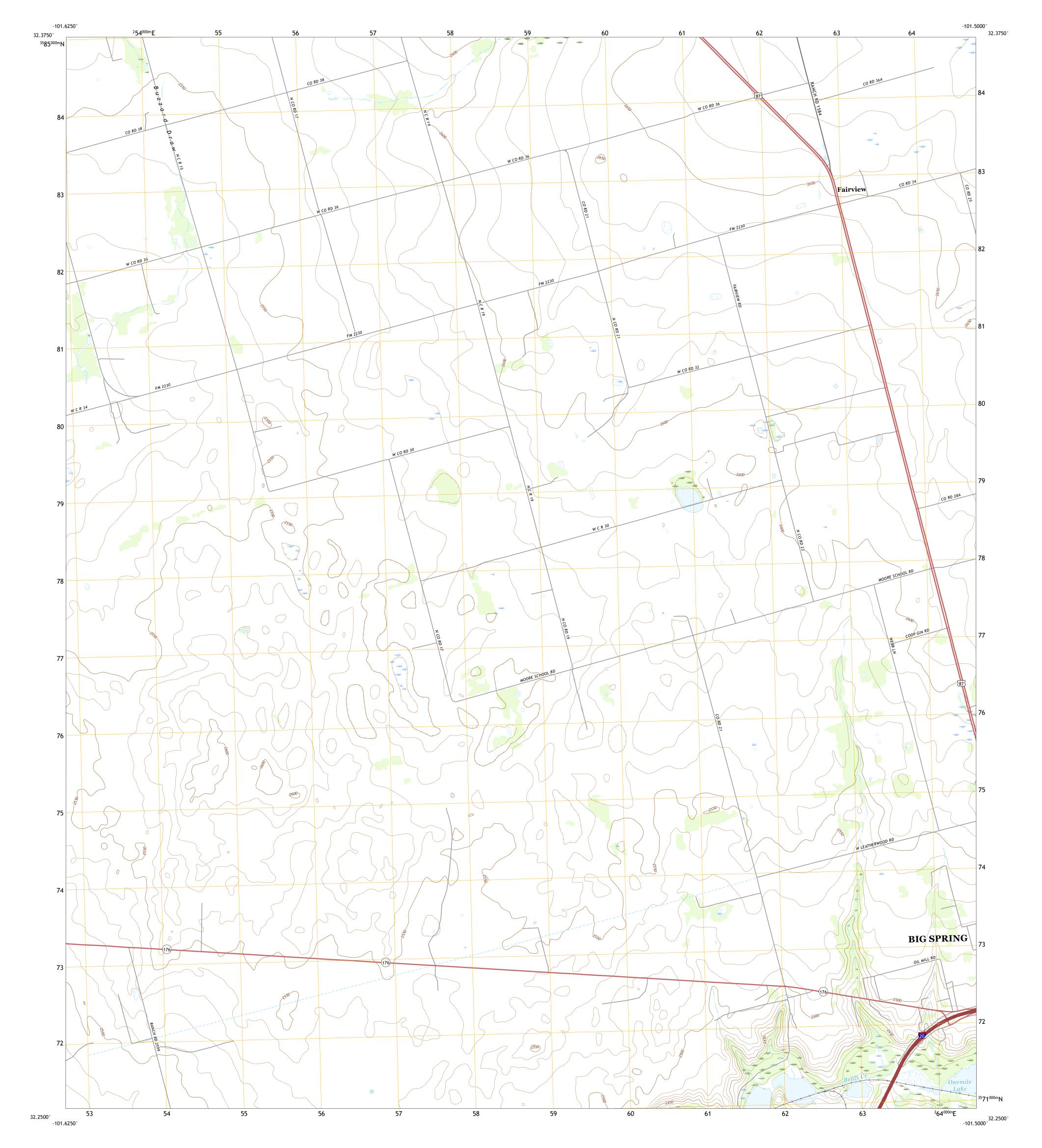


U.S. DEPARTMENT OF THE INTERIOR U.S. GEOLOGICAL SURVEY

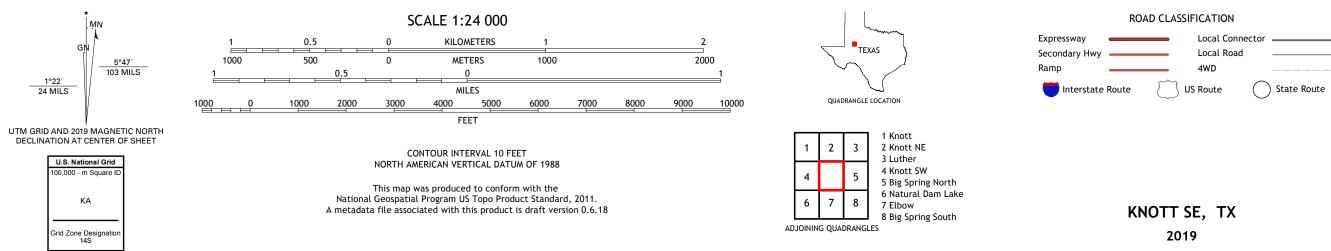






Produced by the United States Geological Survey North American Datum of 1983 (NAD83) World Geodetic System of 1984 (WGS84). Projection and 1 000-meter grid:Universal Transverse Mercator, Zone 14S This map is not a legal document. Boundaries may be generalized for this map scale. Private lands within government reservations may not be shown. Obtain permission before entering private lands.

Imagery.... Roads..... Names.....National Hydrography Dataset, 2002 -.....National Elevation Dataset,Multiple sources; see metadata file 2016 -Hydrography..... Contours.... Boundaries... Wetlands... ..FWS National Wetlands Inventory 2004 - 2008



NSN. 7643016396827 NGA REF NO. US GS X 24 K 23882
