



PU

Grid Zone Designation

QU

Produced by the United States Geological Survey

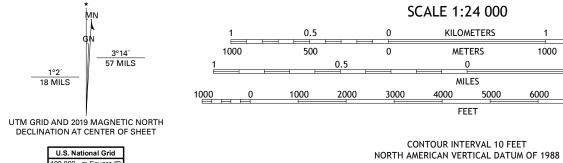
North American Datum of 1983 (NAD83) World Geodetic System of 1984 (WGS84). Projection and 1 000-meter grid:Universal Transverse Mercator, Zone 14R

entering private lands.

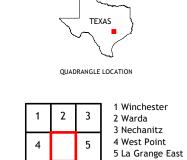
Hydrography...... Contours.....

Boundaries...

Imagery... Roads..... Names....



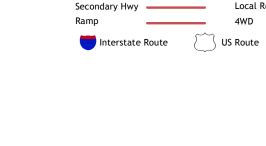
This map was produced to conform with the National Geospatial Program US Topo Product Standard, 2011. A metadata file associated with this product is draft version 0.6.18



ADJOINING QUADRANGLES

6 Muldoon 7 Swiss Alp

8 Ammannsville



Local Road

State Route

4WD