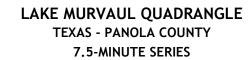
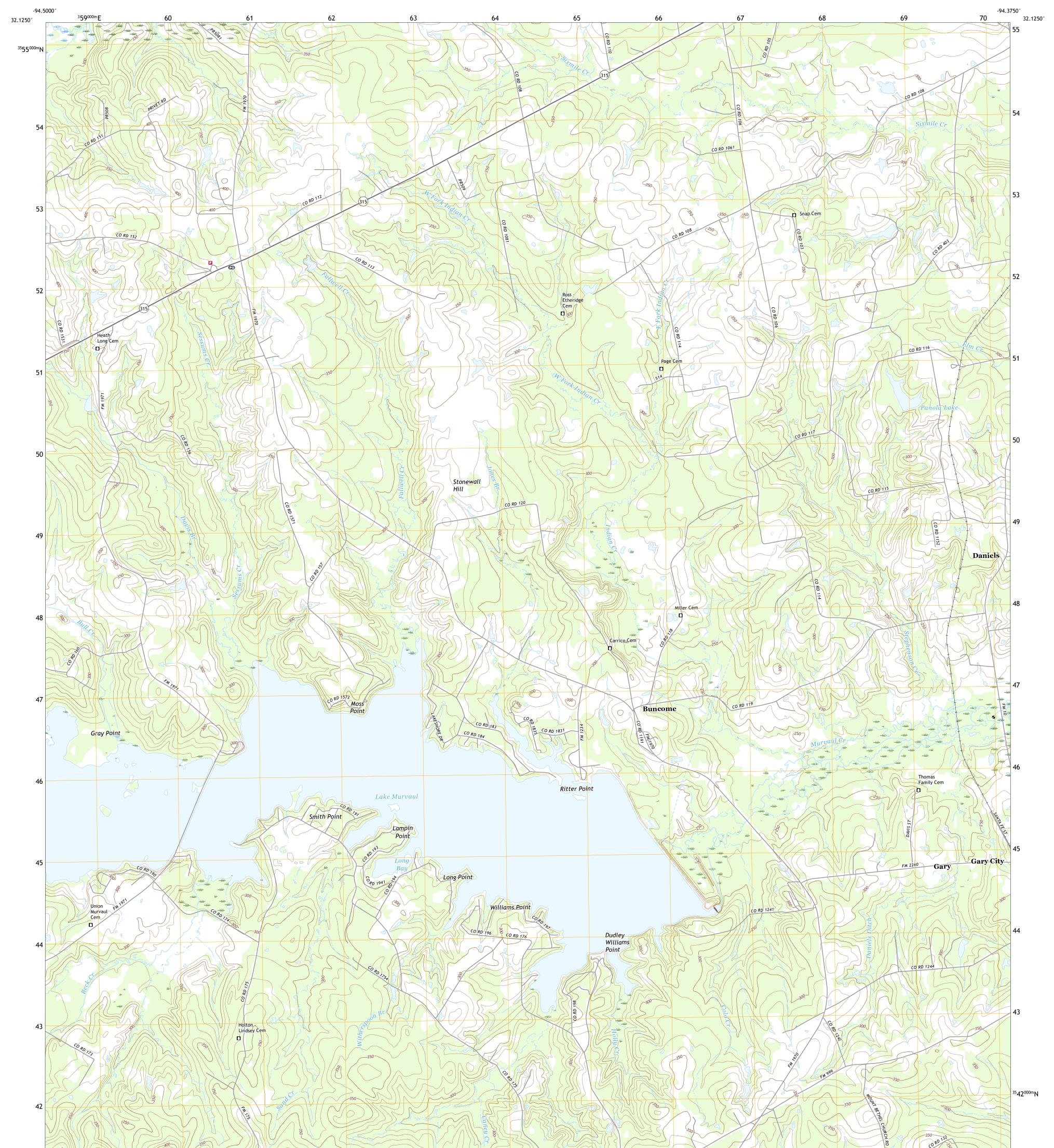


U.S. DEPARTMENT OF THE INTERIOR U.S. GEOLOGICAL SURVEY










Produced by the United States Geological Survey North American Datum of 1983 (NAD83) World Geodetic System of 1984 (WGS84). Projection and 1 000-meter grid:Universal Transverse Mercator, Zone 15S\15R This map is not a legal document. Boundaries may be generalized for this map scale. Private lands within government reservations may not be shown. Obtain permission before entering private lands.

.....NAIP, October 2016 - November 2016U.S. Census Bureau, 2018GNIS, 1979 - 2018National Hydrography Dataset, 2004National Elevation Dataset, 2003 - 2004 ources; see metadata file 2016 - 2017 Imagery... Roads..... Names..... Hydrography..... Contours.... Boundaries... ...Multiple sources; Wetlands ..FWS National Wetlands... Inventory



NSN. 7643016396910 NGA REF NO. US GS X 24 K 24578

State Route