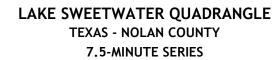
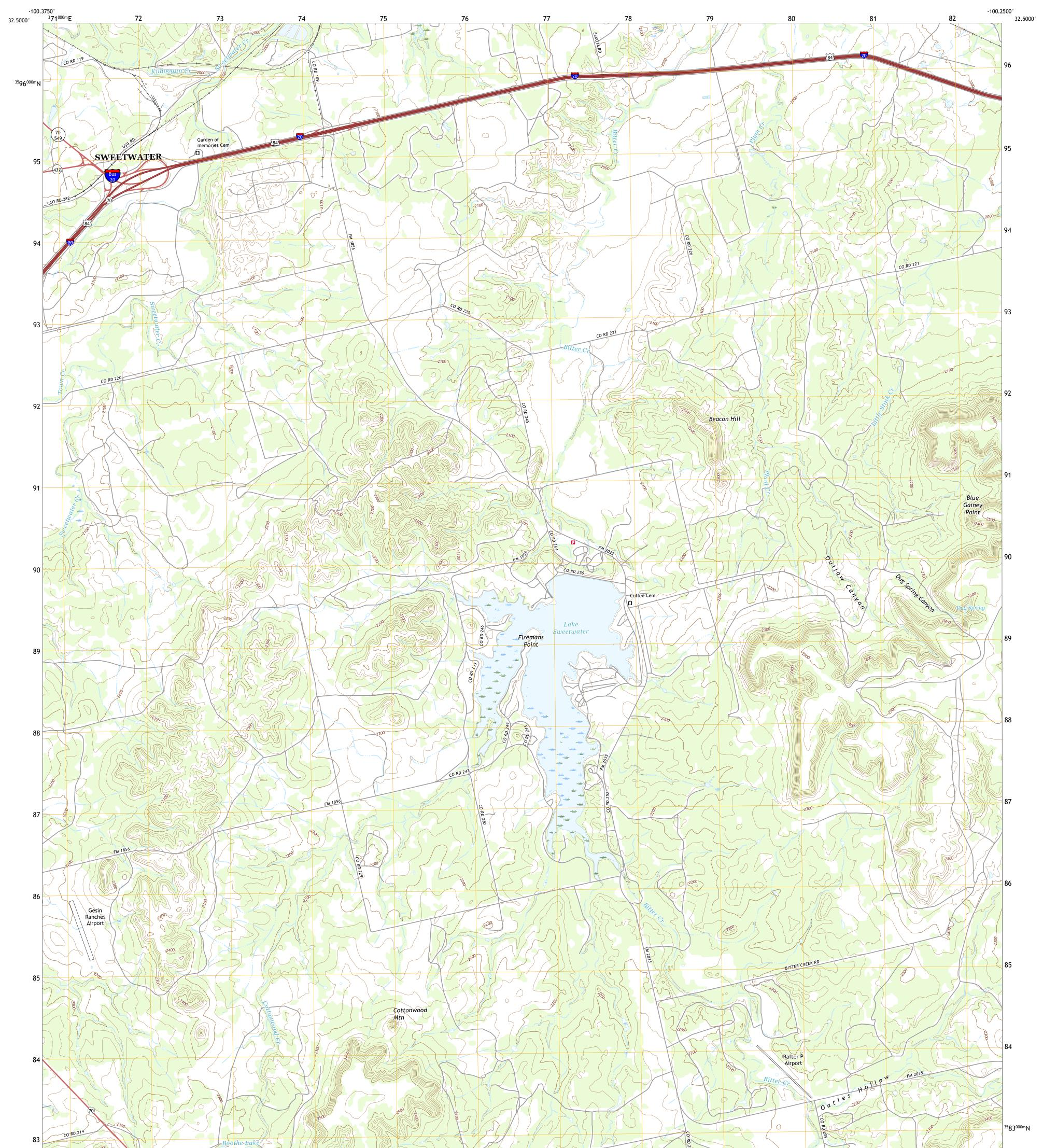


U.S. DEPARTMENT OF THE INTERIOR U.S. GEOLOGICAL SURVEY



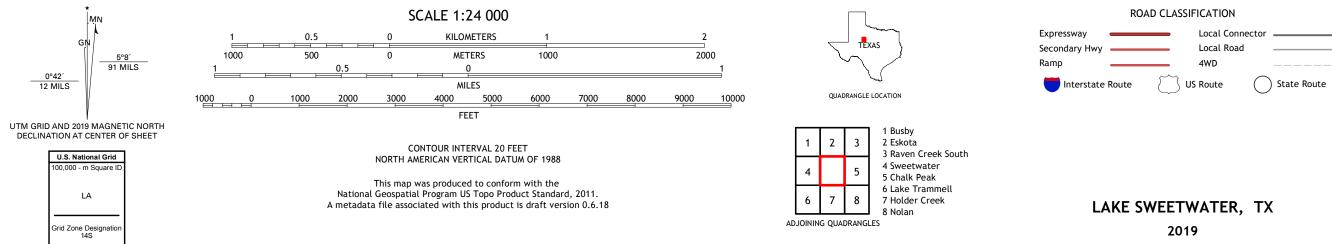






Produced by the United States Geological Survey North American Datum of 1983 (NAD83) World Geodetic System of 1984 (WGS84). Projection and 1 000-meter grid:Universal Transverse Mercator, Zone 14S This map is not a legal document. Boundaries may be generalized for this map scale. Private lands within government reservations may not be shown. Obtain permission before entering private lands.

Imagery......NAIP, September 2016 - November 2016Roads.........NAIP, September 2016 - November 2016Roads...........National U.S. Census Bureau, 2015 - 2018Names............GNIS, 1979 - 2015Hydrography......National Hydrography Dataset, 2002 - 2018Contours......National Elevation Dataset, 2016Boundaries.....Multiple sources; see metadata file 2016 - 2017Wetlands.......FWS National Wetlands Inventory 1984 - 1985



NSN. 7 6 4 3 0 1 6 3 9 6 9 2 1 NGA REF NO. US GS X 2 4 K 2 4 6 6 5