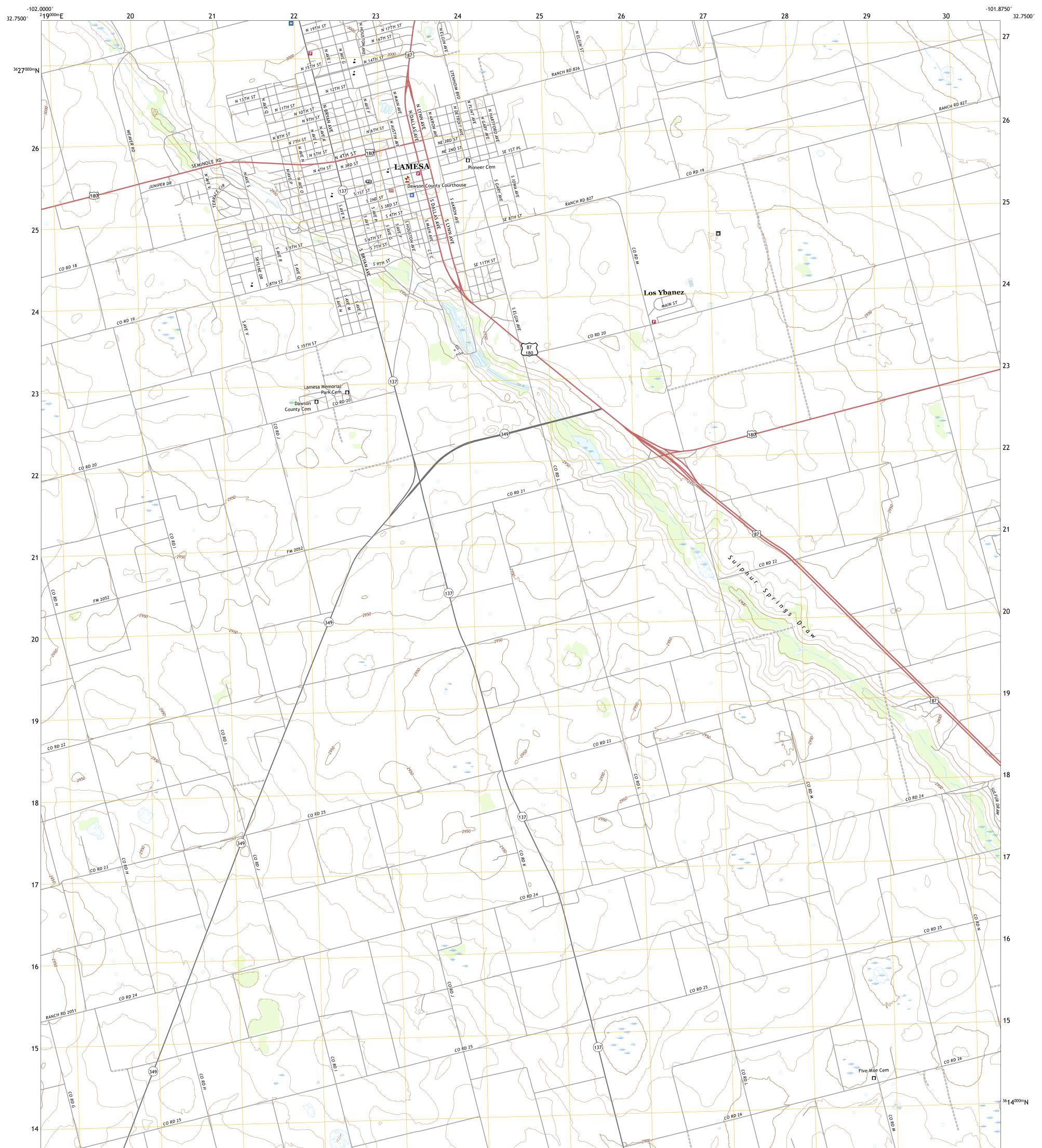


## U.S. DEPARTMENT OF THE INTERIOR U.S. GEOLOGICAL SURVEY








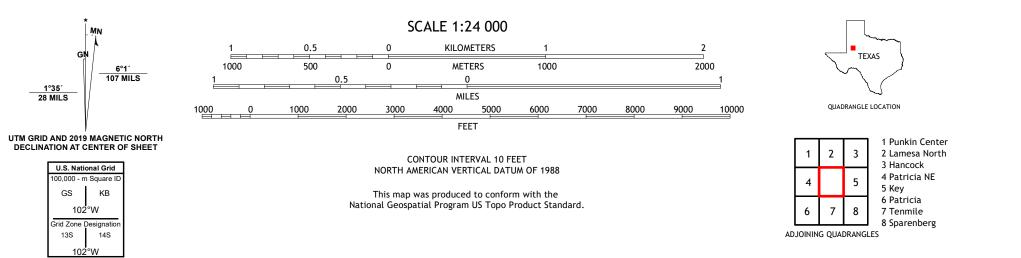


Produced by the United States Geological Survey North American Datum of 1983 (NAD83) World Geodetic System of 1984 (WGS84). Projection and 1 000-meter grid:Universal Transverse Mercator, Zone 135\145 This map is not a legal document. Boundaries may be generalized for this map scale. Private lands within government reservations may not be shown. Obtain permission before entering private lands.



GN

1°35′ 28 MILS







## NSN. 7 6 4 3 0 1 6 3 9 6 9 3 3 NGA REF NO.U S G S X 2 4 K 2 4 8 0 9