
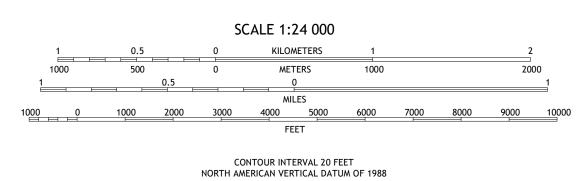


..FWS National Wetlands Inventory Not Available

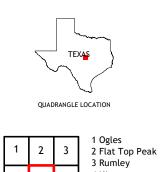
-98.2500°



Grid Zone Designation



This map was produced to conform with the National Geospatial Program US Topo Product Standard.



4 Nix 5 Kempner

7 8 6 Naruna 7 Lake Victor 8 Bachelor Peak

ADJOINING QUADRANGLES



-98.1250°