
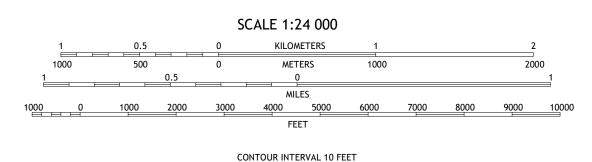


U.S. DEPARTMENT OF THE INTERIOR

**U.S. GEOLOGICAL SURVEY** 



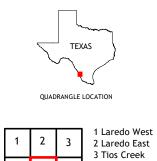
Grid Zone Designati 14R



NORTH AMERICAN VERTICAL DATUM OF 1988

This map was produced to conform with the

National Geospatial Program US Topo Product Standard.



ADJOINING QUADRANGLES

4 Laredo West OE S 5 Blancas Creek North

8 Blancas Creek South

6 Isla Mesteno

7 O'Keefe Lake

