




Produced by the United States Geological Survey

North American Datum of 1983 (NAD83) World Geodetic System of 1984 (WGS84). Projection and 1 000-meter grid:Universal Transverse Mercator, Zone 13S

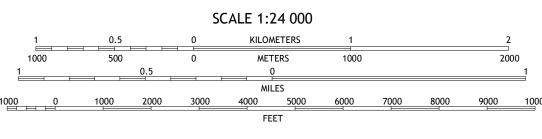
Imagery.... Roads..... Names.....

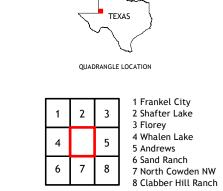
Boundaries...

Hydrography..... Contours....



Grid Zone Designation





ADJOINING QUADRANGLES

