
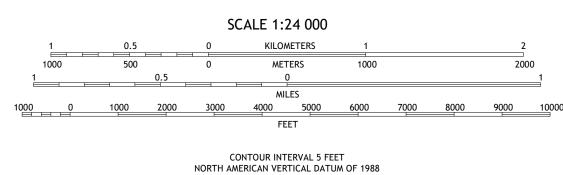


..FWS National Wetlands Inventory Not Available

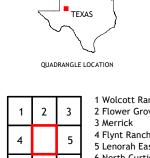
Produced by the United States Geological Survey



102°W



This map was produced to conform with the National Geospatial Program US Topo Product Standard.



Secondary Hwy

Interstate Route

Ramp