
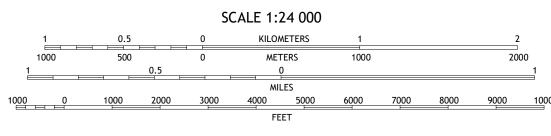


Imagery.... Roads..... Names..... ..FWS National Wetlands Inventory Not Available

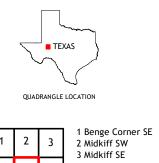


GQ KV

102°W



CONTOUR INTERVAL 5 FEET
NORTH AMERICAN VERTICAL DATUM OF 1988 This map was produced to conform with the National Geospatial Program US Topo Product Standard.

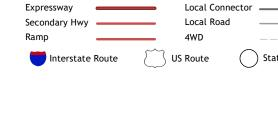


ADJOINING QUADRANGLES

4 Hanks Ranch

5 Sevenmile Corner NE 6 Marlboro Canyon SE 7 Sevenmile Corner

8 Sevenmile Corner SE



ROAD CLASSIFICATION

LINDSEY RANCH, TX

2022