

Secondary Hwy -

Interstate Route

Ramp

Local Connector —

State Route


Local Road

4WD

US Route

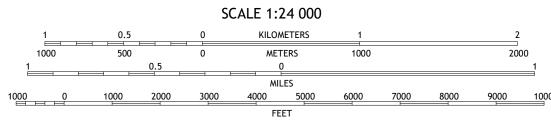
..FWS National Wetlands Inventory Not Available

Wetlands...



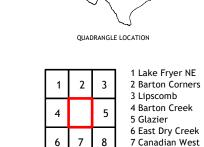
LE

Grid Zone Designation



CONTOUR INTERVAL 20 FEET NORTH AMERICAN VERTICAL DATUM OF 1988

This map was produced to conform with the National Geospatial Program US Topo Product Standard.



ADJOINING QUADRANGLES