
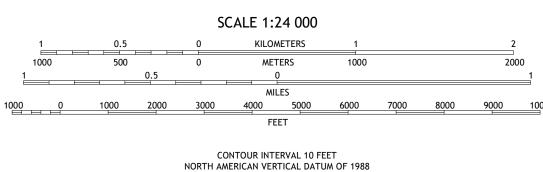


..FWS National Wetlands Inventory Not Available

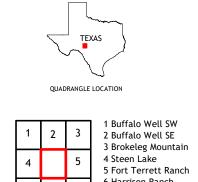


LU

Grid Zone Designation



This map was produced to conform with the National Geospatial Program US Topo Product Standard.



ADJOINING QUADRANGLES

7 8 6 Harrison Ranch 7 Stewart Ranch 8 Bundy Ranch

