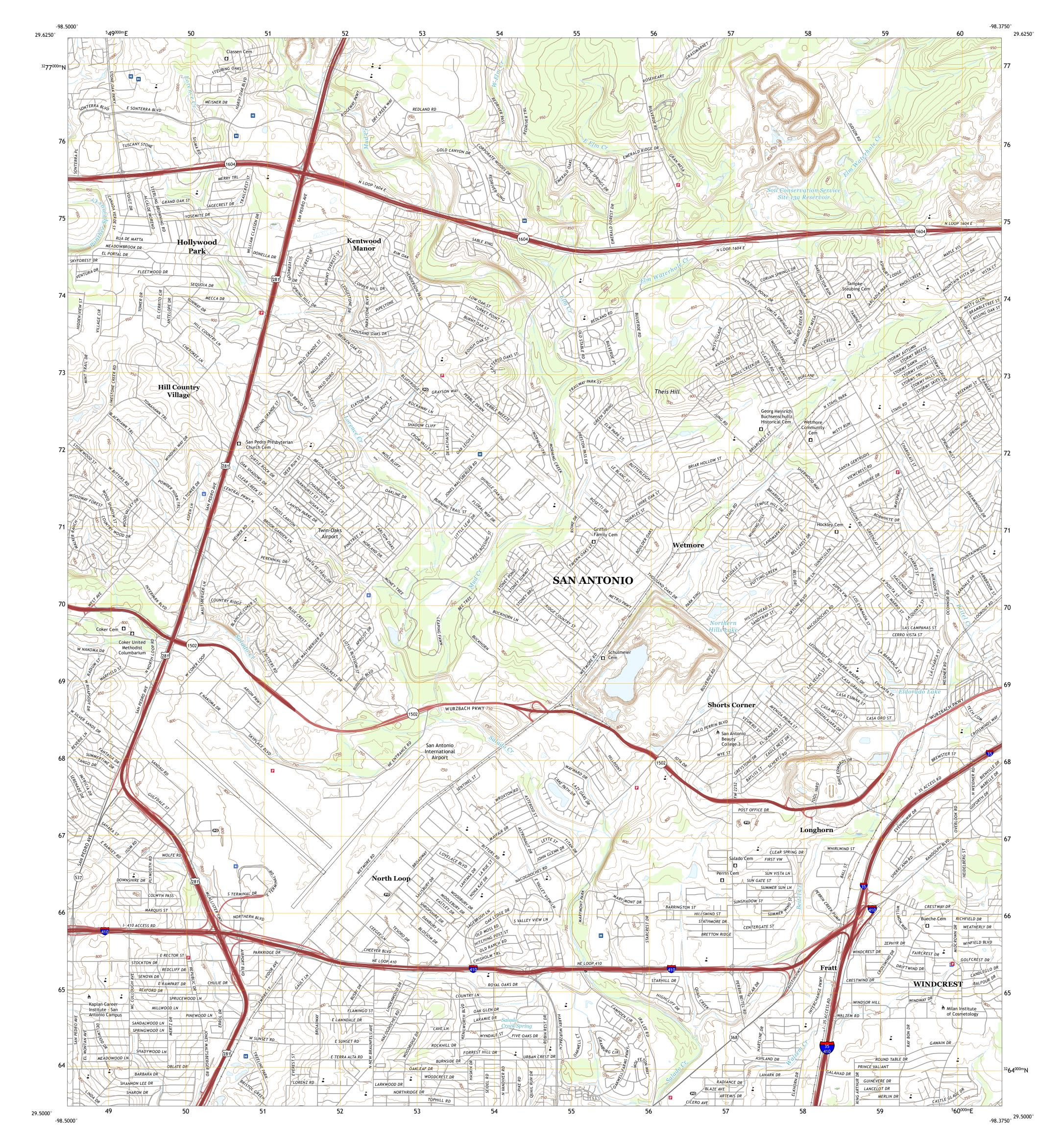


## U.S. DEPARTMENT OF THE INTERIOR U.S. GEOLOGICAL SURVEY

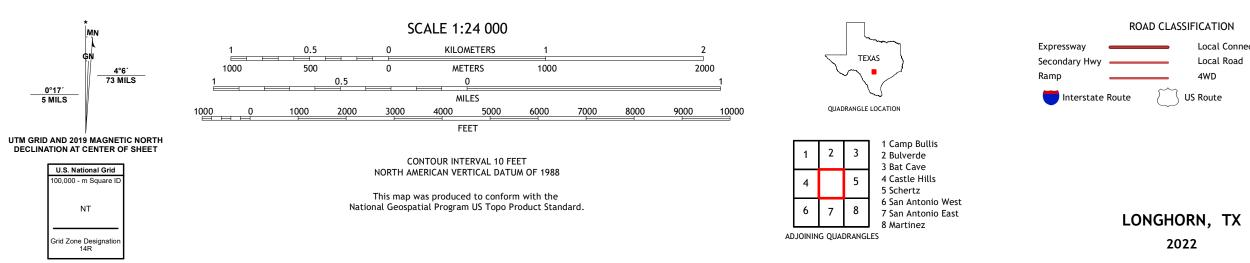



LONGHORN QUADRANGLE TEXAS - BEXAR COUNTY 7.5-MINUTE SERIES



Produced by the United States Geological Survey North American Datum of 1983 (NAD83) World Geodetic System of 1984 (WGS84). Projection and 1 000-meter grid: Universal Transverse Mercator, Zone 14R This map is not a legal document. Boundaries may be generalized for this map scale. Private lands within government reservations may not be shown. Obtain permission before entering private lands.

Imagery.... Roads..... ...NAIP, September 2016 - November 2016 Names..... .....National Hydrography Dataset, 2003 -.....National Elevation Dataset, ....Multiple sources; see metadata file 2019 -2018 2019 2021 Hydrography..... Contours.. Boundaries... ..FWS National Wetlands... Wetlands Inventory Not Available





Local Connector \_\_\_\_

4WD