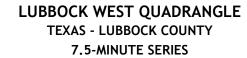
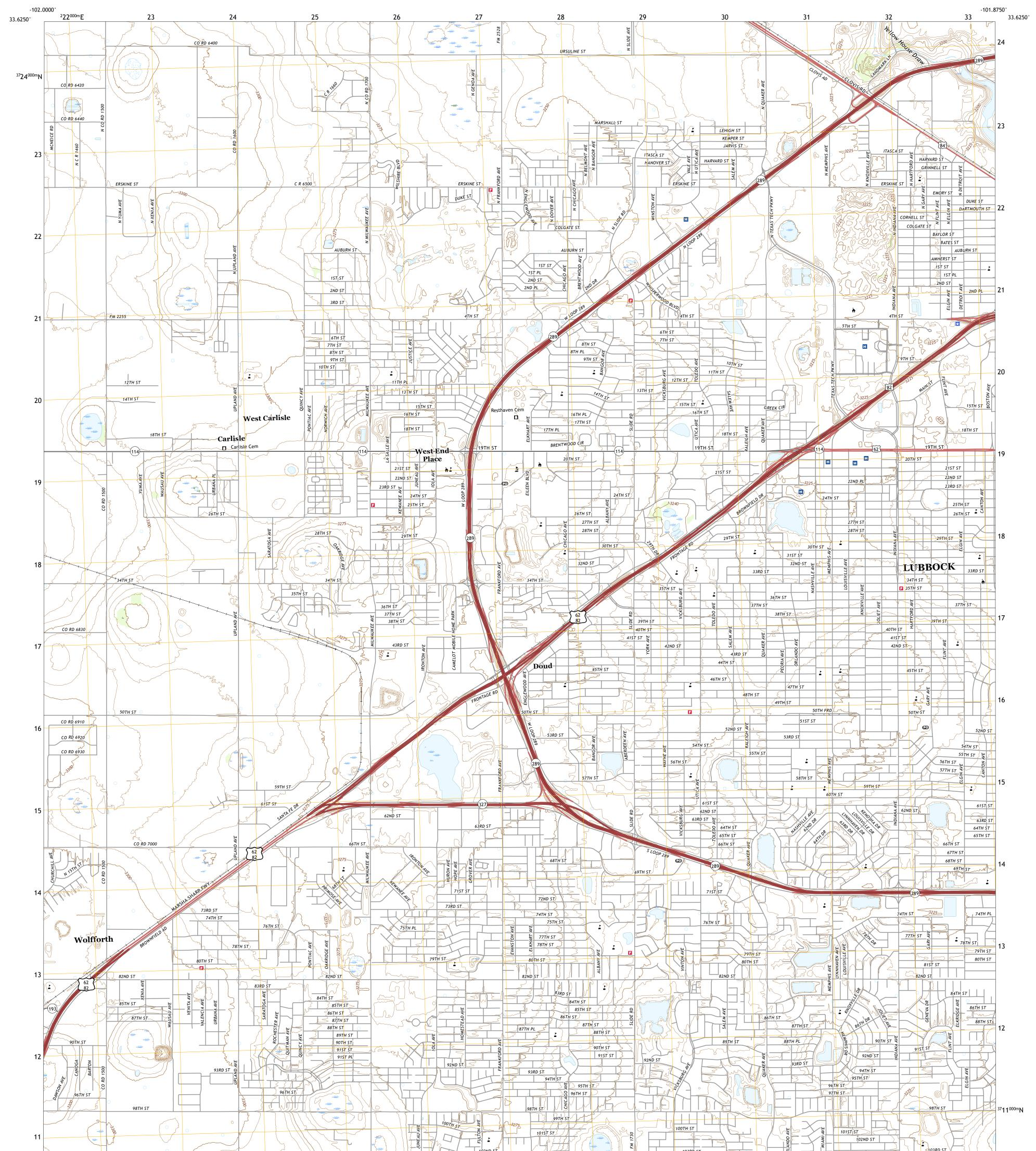



U.S. GEOLOGICAL SURVEY

The National Map US Topo

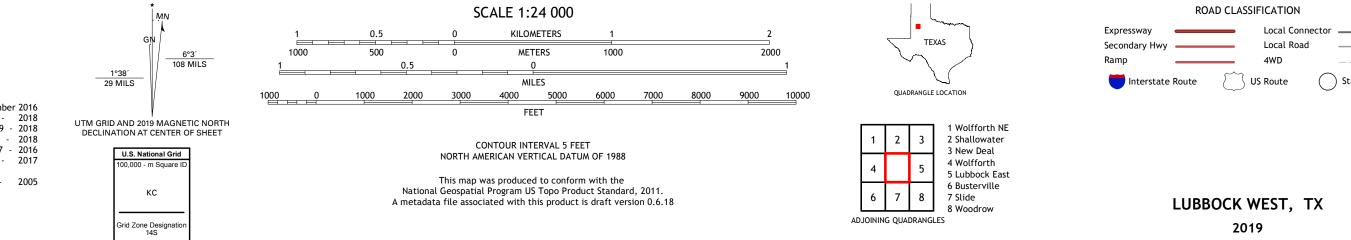






Produced by the United States Geological Survey North American Datum of 1983 (NAD83) World Geodetic System of 1984 (WGS84). Projection and 1 000-meter grid:Universal Transverse Mercator, Zone 13S\14S This map is not a legal document. Boundaries may be generalized for this map scale. Private lands within government reservations may not be shown. Obtain permission before entering private lands.

Imagery.. Roads..... ...NAIP, October 2016 - November 2016 U.S. Census Bureau, 2015 - 2018GNIS, 1979 - 2018 Names.... ..National Hydrography Dataset, 2004 - 2018 Hydrography.....National Elevation Dataset, 2007 - 2016 ...Multiple sources; see metadata file 2016 - 2017 Contours.. Boundaries... ..FWS National Wetlands Inventory 2003 - 2005 Wetlands..



NSN. 7 6 4 3 0 1 6 3 9 7 1 3 0 NGA REF NO. US GS X 2 4 K 2 6 8 5 4

State Route