
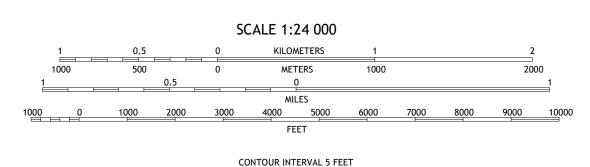


30.1250°

-95.7500°

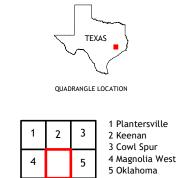


Grid Zone Designati 15R



NORTH AMERICAN VERTICAL DATUM OF 1988

This map was produced to conform with the National Geospatial Program US Topo Product Standard.



ADJOINING QUADRANGLES

6 Hockley 7 Rose Hill

8 Tomball



²47^{000m}E -95.6250° 30.1250°