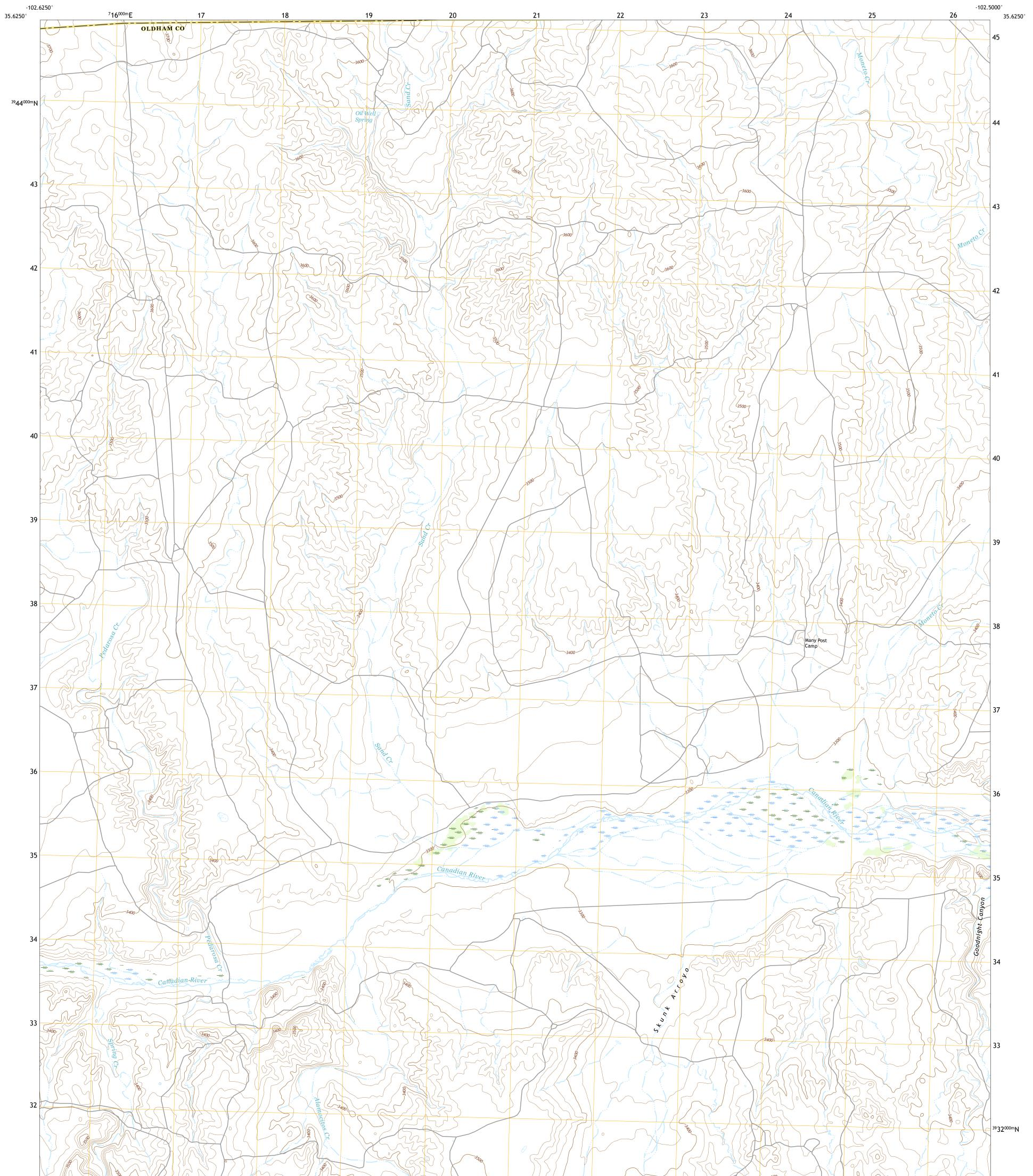



## U.S. DEPARTMENT OF THE INTERIOR U.S. GEOLOGICAL SURVEY



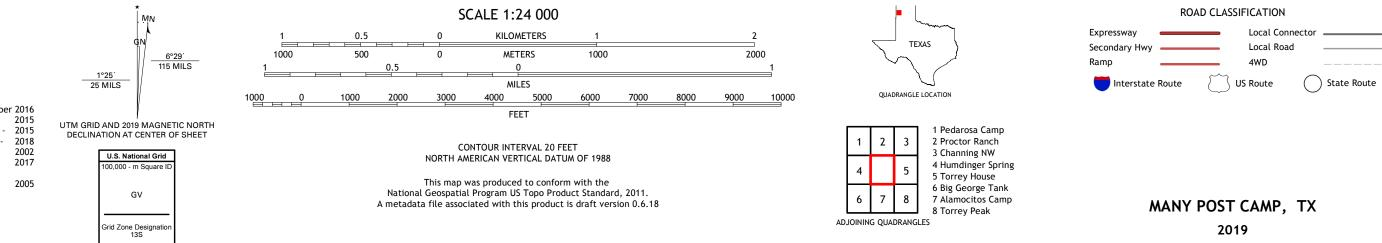
MANY POST CAMP QUADRANGLE TEXAS 7.5-MINUTE SERIES





Produced by the United States Geological Survey North American Datum of 1983 (NAD83) World Geodetic System of 1984 (WGS84). Projection and 1 000-meter grid:Universal Transverse Mercator, Zone 13S This map is not a legal document. Boundaries may be generalized for this map scale. Private lands within government reservations may not be shown. Obtain permission before entering private lands.

Imagery......NAIP, September 2016 - November 2016 Roads......U.S. Census Bureau, 2015 Names.....GNIS, 1979 - 2015 Hydrography.....National Hydrography Dataset, 2005 - 2018 Contours.....National Elevation Dataset, 2002 Boundaries.....Multiple sources; see metadata file 2016 - 2017 Wetlands.....FWS National Wetlands Inventory 2003 - 2005



## NSN. 7 6 4 3 0 1 6 3 9 7 1 8 4 NGA REF NO. US GSX 2 4 K 2 7 5 7 1