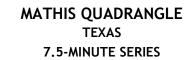
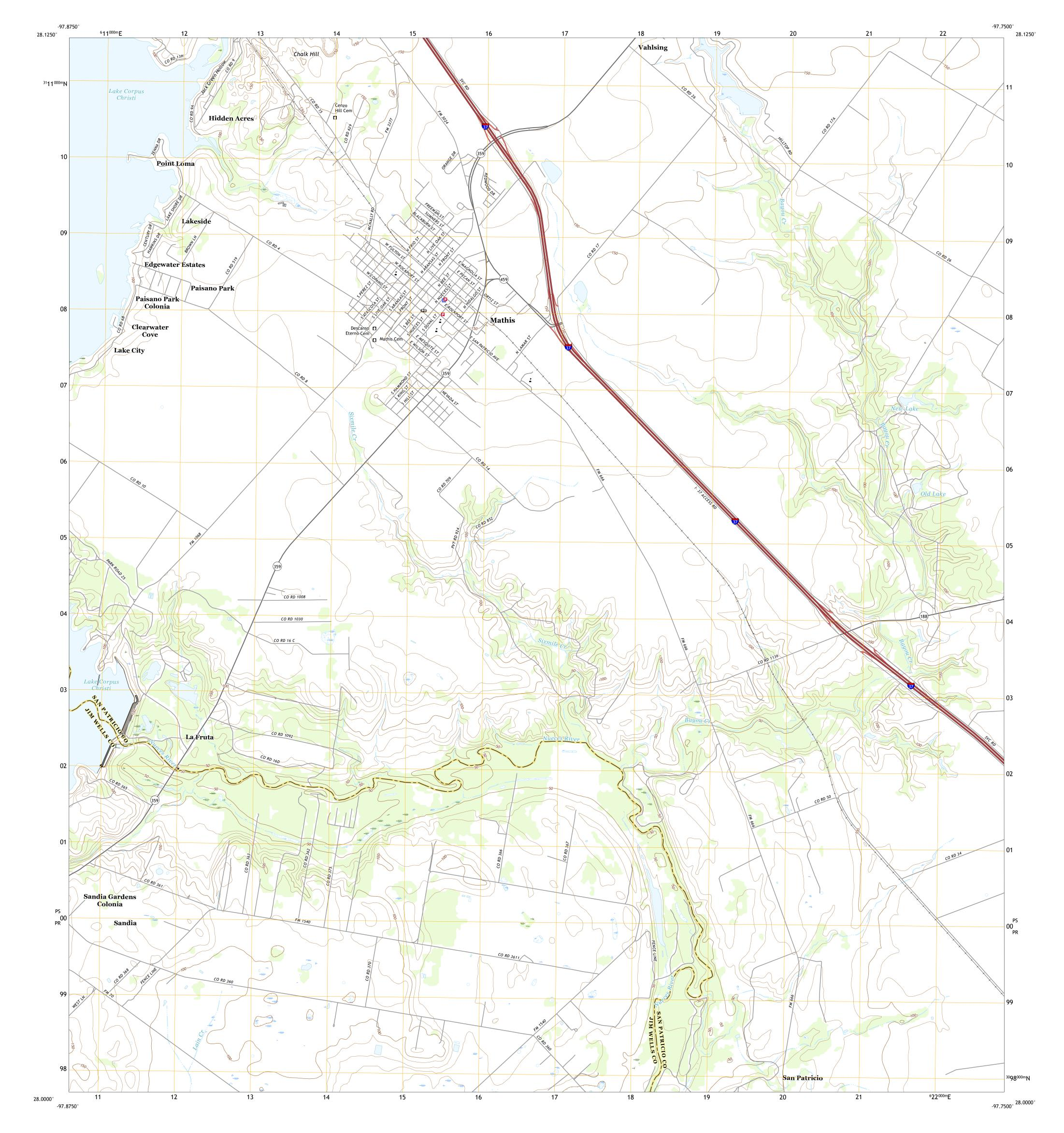


## U.S. DEPARTMENT OF THE INTERIOR U.S. GEOLOGICAL SURVEY

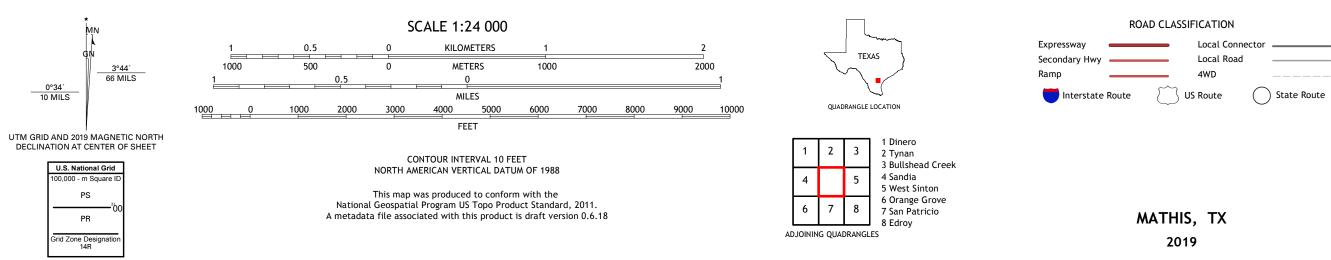






Produced by the United States Geological Survey North American Datum of 1983 (NAD83) World Geodetic System of 1984 (WGS84). Projection and 1 000-meter grid:Universal Transverse Mercator, Zone 14R This map is not a legal document. Boundaries may be generalized for this map scale. Private lands within government reservations may not be shown. Obtain permission before entering private lands.

Imagery.... Roads..... Names..... ......NAIP, October 2016 - December 2016 .....U.S. Census Bureau, 2015 - 2018 .....GNIS, 1979 - 2018 .....National Hydrography Dataset, 2003 .....National Elevation Dataset, 2008 - 2012 ....Multiple sources; see metadata file 2016 - 2017 Hydrography..... Contours.. Boundaries... ..FWS National Wetlands Inventory 1992 - 2006 Wetlands...



## NSN. 7643016397213 NGA REF NO. US GS X 24 K 28007

\_\_\_\_