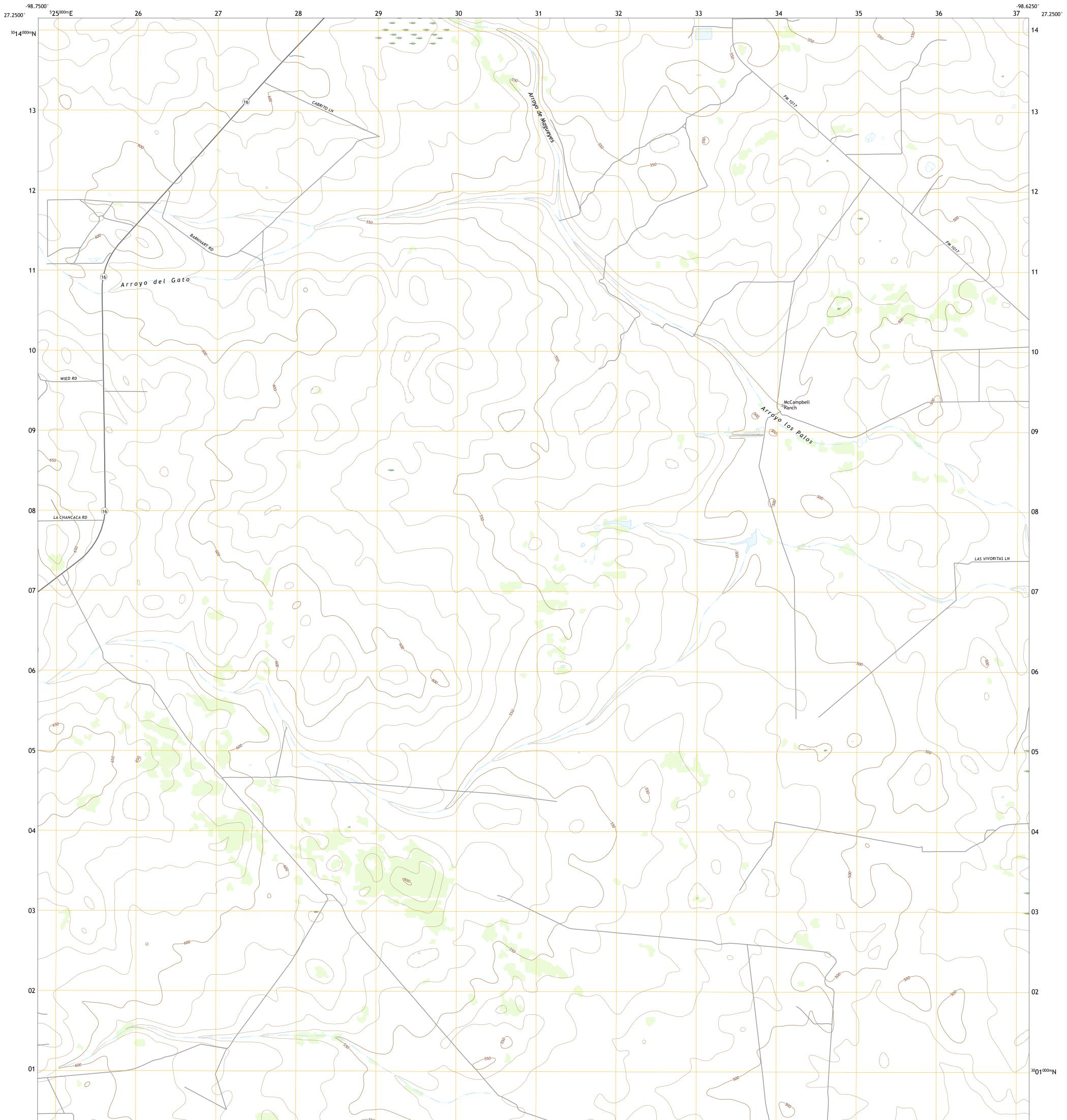
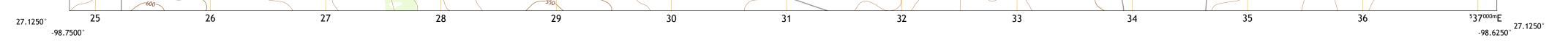


MCCAMPBELL RANCH QUADRANGLE TEXAS - JIM HOGG COUNTY 7.5-MINUTE SERIES






Produced by the United States Geological Survey North American Datum of 1983 (NAD83) World Geodetic System of 1984 (WGS84). Projection and 1 000-meter grid:Universal Transverse Mercator, Zone 14R This map is not a legal document. Boundaries may be generalized for this map scale. Private lands within government reservations may not be shown. Obtain permission before entering private lands.

Science for a changing world

U.S. DEPARTMENT OF THE INTERIOR

U.S. GEOLOGICAL SURVEY



NSN. 7 6 4 3 0 1 6 3 9 7 2 4 4 NGA REF NO. US GSX24 K 2 8 2 2 3