
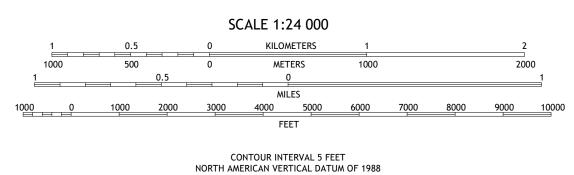


..FWS National Wetlands Inventory Not Available

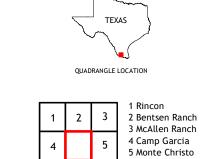


NQ

Grid Zone Designation



This map was produced to conform with the National Geospatial Program US Topo Product Standard.



ADJOINING QUADRANGLES

6 Sullivan City 8 7 Citrus City

8 Alton

