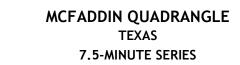
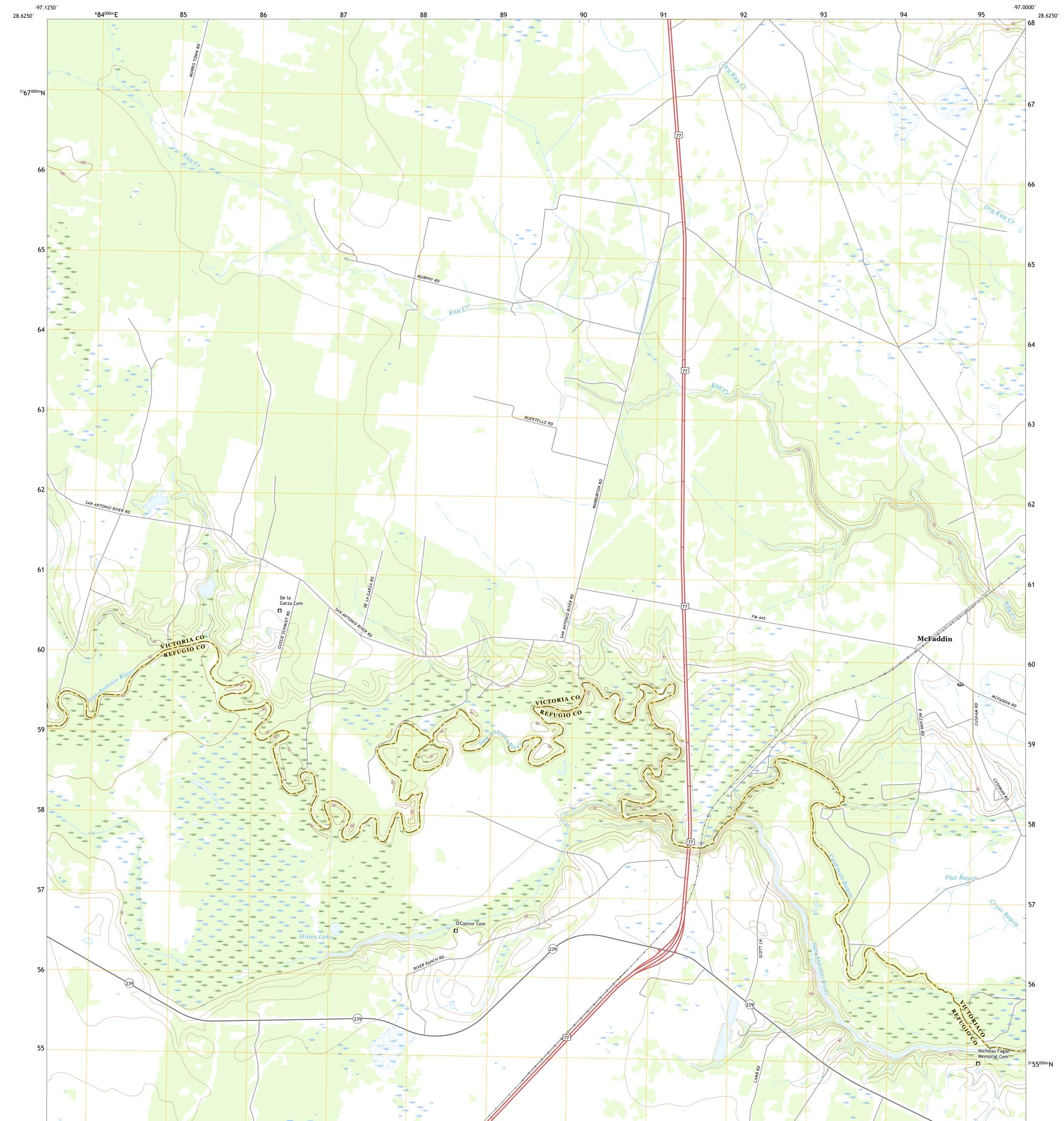


Science for a changing world

U.S. DEPARTMENT OF THE INTERIOR U.S. GEOLOGICAL SURVEY



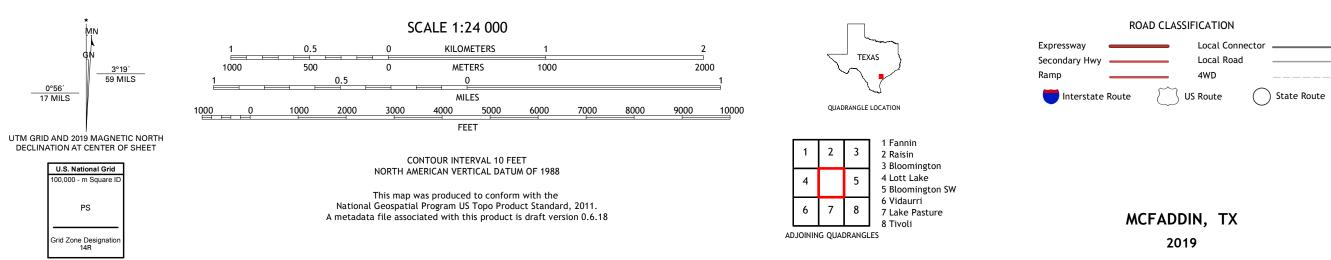


The National Map US Topo



Produced by the United States Geological Survey North American Datum of 1983 (NAD83) World Geodetic System of 1984 (WGS84). Projection and 1 000-meter grid:Universal Transverse Mercator, Zone 14R This map is not a legal document. Boundaries may be generalized for this map scale. Private lands within government reservations may not be shown. Obtain permission before entering private lands.

.....NAIP, September 2016 - December 2016 U.S. Census Bureau, 2015 - 2018GNIS, 1979 - 2018National Hydrography Dataset, 2003 - 2018National Elevation Dataset, 2008Aultiple sources; see metadata file 2016 - 2017 Imagery.... Roads..... Names..... Hydrography..... Contours..... Boundaries...... 1992 Wetlands... ..FWS National Wetlands Inventory



NSN. 7643016324K70851
