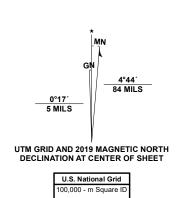
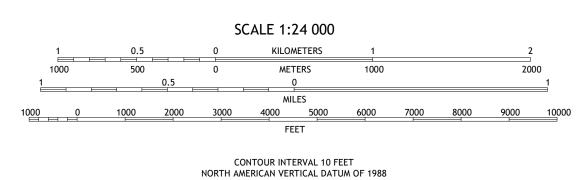


31.1250°

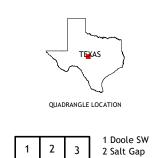
-99.6250°



Grid Zone Designation



This map was produced to conform with the National Geospatial Program US Topo Product Standard.



ADJOINING QUADRANGLES

3 Lohn 4 Pasche

8 Brady SW

7 8 6 Callan 7 Needle Creek

5 West Sweden

RANCH RD 2028



452000mE

-99.5000° 31.1250°