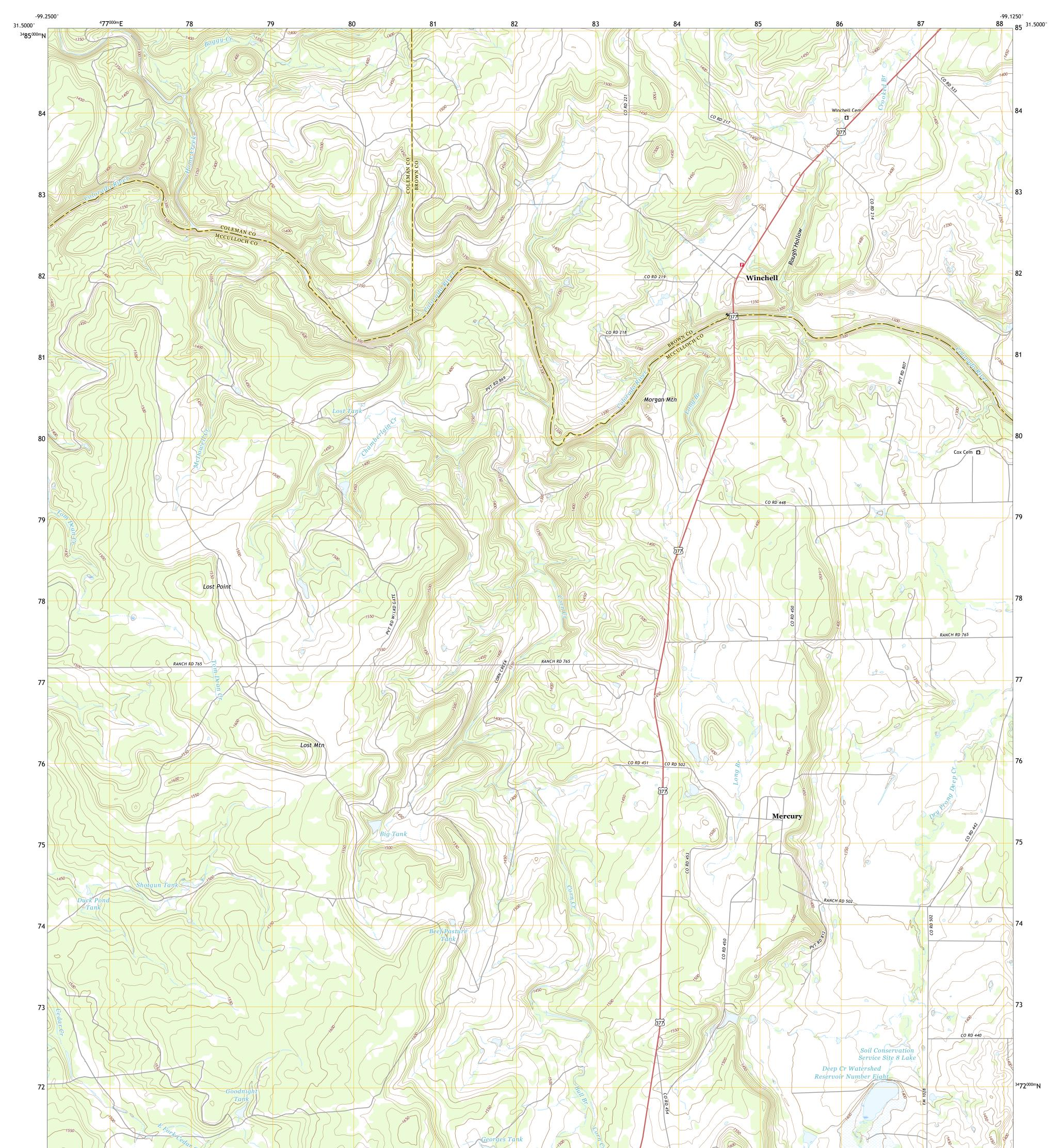



U.S. DEPARTMENT OF THE INTERIOR U.S. GEOLOGICAL SURVEY



MERCURY QUADRANGLE TEXAS 7.5-MINUTE SERIES





Produced by the United States Geological Survey North American Datum of 1983 (NAD83) World Geodetic System of 1984 (WGS84). Projection and 1 000-meter grid:Universal Transverse Mercator, Zone 14R This map is not a legal document. Boundaries may be generalized for this map scale. Private lands within government reservations may not be shown. Obtain permission before entering private lands.

 Imagery......NAIP, August 2016 - November 2016

 Roads.......U.S. Census Bureau, 2015 - 2018

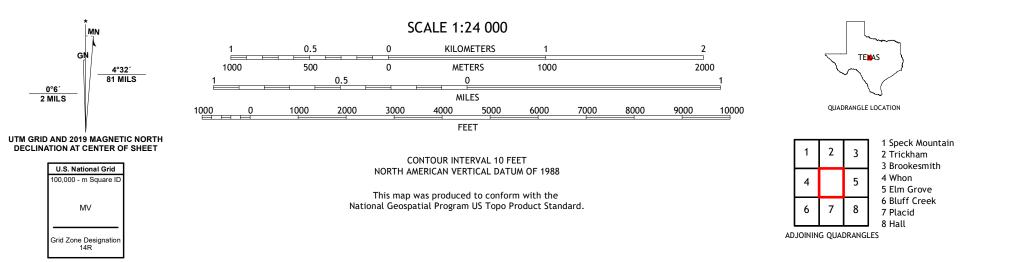
 Names......GNIS, 1979 - 2022

 Hydrography.....National Hydrography Dataset, 2002 - 2018

 Contours.....National Elevation Dataset, 2021

 Boundaries......Multiple sources; see metadata file 2019 - 2021

 Wetlands......FWS National Wetlands Inventory Not Available





MERCURY, TX

2022

